


Public Works Department Letter of Intent


Applicant Information: PLEASE PRINT

First Name:	Last Name:
Name of Business:	
Mailing Address:	
Home/Cell Phone #:	
Email Address:	
Property Information	
Address:	
Tax Map # / Property Identification ?	
Will drainage patterns be changed o	
	an must be prepared by design professional as allowed to by the state of
South Carolina LLR.	
Please provi	ide a detailed explanation of your proposed activity:
Signature:	Date:



SINGLE FAMILY RESIDENTIAL & TOWNHOME APPLICATION EROSION PROTECTION & SEDIMENT CONTROL CERTIFICATION

Application Date —		
Applicant Information OWNER:	Contact:	
	STATE:	ZIP CODE:
PHONE:	CELL PHONE:	_ FAX:
EMAIL:		
Property Information PARCEL/TMS#:		
DEVELOPMENT ADDRES	SS:	
CITY:	ZIP CODE:	
TOTAL ACRES:	DISTURBED ACRES:	
DESCRIBE WORK:		
Owner/Operator must sign		with the County's Construction
Activity Management Requirement Acre in the attached document. authorize and consent that Char ensure compliance with all relativestications.	law that I understand and will comply ents for Single Family Residential Struit I will ensure that the control measures eleston County inspectors may enter used requirements of the Ordinance on to be conducting work on the proper	uctures Disturbing Less Than 1 is are maintained. I further upon the premises as necessary to ir Manual. I further ensure that I have all
NAME (Please Print):		
SIGNATURE:	DA	




CLEARING AND GRUBBING APPLICATION

EROSION PROTECTION & SEDIMENT CONTROL CERTIFICATION

(5000 sf - ½ acres with no proposed development)


Application Date -		
Applicant Informatio	n Contact:	
CITY:	STATE:	ZIP CODE:
PHONE:	CELL PHONE:	FAX:
EMAIL:		
Property Information PARCEL/TMS#:		
DEVELOPMENT ADDR	ESS:	
CITY:	ZIP CODE:	_
TOTAL ACRES:	DISTURBED ACRES:	
DESCRIBE WORK:		
Owner/Operator must si	gn the certification below.	
Activity Management Required Acre in the attached document authorize and consent that Chaensure compliance with all relationships and consent that all relationships are supplied to the consent that are supplied to the consent that all relationships are supplied to the consent that are suppl	of law that I understand and will complynents for Single Family Residential Stat. I will ensure that the control measure arleston County inspectors may enter lated requirements of the Ordinance on to be conducting work on the property.	ructures Disturbing Less Than 1 es are maintained. I further upon the premises as necessary to or Manual. I further ensure that I have all
NAME (Please Print):		
SIGNATURE	D	ATE:



SMALL COMMERCIAL APPLICATION

(Only applicable for sites that disturb less than ½ acre)


A.	Name of Activity:					
В.	Applicant Name:					
	Address:					
	City:	State:	Zip:			
	Phone: Mobil	e:	Fax: _			
	Email Address (optional):					
C.	Property Info: Check Box Address: City:,	if same as above				
	City:,	South Carolina	Zip:			
	Tax Map Number(s):					
D.	Disturbed area to the nearest tenth of a					
E.	Is this a linear construction project tha	t disturbs less than one acre	?	YES	NO	
	Are there any wetlands/Waters of the			YES	NO	
	Are there any flooding problems on or			YES	NO	
	Where does this stormwater discharge					
Att an out	<u>eject Sketch</u> : (Drawn To Scale) ach to this application a project sketch outline of the limits of the disturbed a falls; location of 100-year flood plain; iment and erosion control measures (sil	that includes all of the fo area; location of existing a necessary measures for en	llowing and propergy dis	: Location bosed storm sipation; p	of all proposed distunwater management	control
Ap I he sub	plicant's Certification: ereby certify that all land disturbance, emitted in accordance with this applicat reof. I further authorize and consent cessary to ensure compliance with al	construction, and/or deve ion, and I am responsible f t that Charleston County	lopment for the la	will be dund disturb	ance and related mai	intenance
— Ap	oplicant's Printed Name	Applicant's Signature			Date	



Linear Application

(Only applicable for linear construction projects 1.0 acre and less)

A.	Name of Activity:					
B.	Applicant Name:					
	Address:					
	City: Mone: Mo	, State:	Zip:			
	Phone: Mo	obile:	Fax:		_	
	Email Address (optional):					
C	Property Info:	Sox if same as above				
С.	Address:	ox if same as above				
	Address:City:	South Carolina 7	7in·			
	Tax Map Number(s):	, South Caronna	⊐rр			
D	Disturbed area to the nearest tenth					
	Is this a linear construction project)	YES	NO	
	Are there any wetlands/Waters of t		•	YES	NO	
	Are there any flooding problems of			YES		
	Where does this stormwater discha			1 ES	NO	
11.	where does this stormwater discha-					
pro if a	neral Narrative: Please give a general possed stormwater runoff patterns, of applicable, wetland and waterbody of the US Army Corps of Engineers are	ffsite stormwater runoff and por disturbance issues must be disc	tential ussed	problems along win	s with adjacent properties. Als	ο,
Att an out	oject Sketch: (Drawn To Scale) each to this application a project sket outline of the limits of the disturb falls; location of 100-year flood platiment and erosion control measures	ed area; location of existing arain; necessary measures for ene	nd pro rgy di	posed sto ssipation;	ormwater management contro	1
I he sub	oplicant's Certification: ereby certify that all land disturbate omitted in accordance with this appleareof. I further authorize and conscessary to ensure compliance with	ication, and I am responsible for sent that Charleston County	or the l	and distu	rbance and related maintenan y enter upon the premises	ce
Δ,	oplicant's Printed Name	Applicant's Signature				



Type I Application

(Only applicable for projects with greater than ½ acre but less than 1 acre disturbance, <u>Not</u> within ½ mile of a Receiving Water Body)

A.	Name of Activity:					
	Applicant Name:					
	Address:					
	City:	, State:	Zip: _			
	City: Mob	ile:	Fax:			
	Email Address (optional):					
C.	Property Info: Check Bo	x if same as above				
	Address:					
	Address:City:Tax Map Number(s):	South Carolina	Zip:			
	Tax Map Number(s):	,				
D.	Disturbed area to the nearest tenth of	an acre:				
	Is this a linear construction project th		re?	YES	NO	
	Are there any wetlands/Waters of the			YES	NO	
	Are there any flooding problems on o			YES	NO	
	Where does this stormwater discharg					
if a	posed stormwater runoff patterns, offs applicable, wetland and waterbody disthe US Army Corps of Engineers and	turbance issues must be di				
Att an out	oject Sketch: (Drawn To Scale) ach to this application a project sketcoutline of the limits of the disturbed falls; location of 100-year flood plain liment and erosion control measures (s	h that includes all of the f earea; location of existing; necessary measures for each	ollowing and pro nergy di	g: Location oposed storestion;	n of all proposed dis	t control
Ap I h sub the	plicant's Certification: ereby certify that all land disturbance mitted in accordance with this applica- reof. I further authorize and conser- cessary to ensure compliance with a	e, construction, and/or devation, and I am responsible at that Charleston Count	elopment for the sy inspe	nt will be dand distur	bance and related ma enter upon the pro	aintenance
— Ar	oplicant's Printed Name	Applicant's Signature			<u></u> Date	



NOTICE OF INTENT (NOI) For Coverage(s) of Primary Permittees Under South Carolina NPDES General Permit For Stormwater Discharges From Construction Activities SCR100000 (Maintain As Part of On-Site SWPPP)

South Carolina Departme and Environmental		
and Environmental	Control	

Si th au Carrent In	e Aputhoriarolinastruc	cial Use Only umber: it Number: SCR10 ittal Package Complete: ssion of this Notice of Intent constitutes notice that oplicant identified in Section II intends to be ized as a Primary Permittee in the state of South a under NPDES General Permit SCR1000000. equired for review and NPDES coverage of each action type are as listed on page 2 of the citions. (Site Name:			
(Mc	difica	ation or Change of Information Only) Prior Approve	d NPDES Permit or File Numb	per:	
Do	you	want this project to be considered for the Exped	dited Review Program (ERP)	? □Yes or □No	(See instructions)
I.	A.	Project (Application/Review) Type(s) (Select ALL New Project (Initial Notification) Ongoin Late Notification Low Impact Developed New Owner/Operator or Company Name Company Modification: (see instructions, attach For MS4 Project Review Ocean and Coastal Resource Management Change of Information/Other (Specify): If Applicable, identify the entity designated as Greer, etc.): MS4 Reviewer	ng Project: Permitted or ment (LID) or Project Design Change (see instructions, attact m B (Major Modifications)) t (OCRM) Review MS4 Reviewer and MS4 Opera	Above Regulator th Form A (Transfer o erator (i.e., Lexing	f Ownership)) ton County, City of
II.	<u>Prin</u>	nary Permittee Information	are you a Lending Insti	[Change of Information
	۸	Person or Company If a Company, Company EIN Primary Permittee Name:	(If applicable): EIN:	tution or L Gove	ernment Entity?
	Α.	Mailing Address:	City.	State [.]	7in [.]
		Mailing Address: Fax:	Email Address:		2.p
		Contact / ODSA Name (If different from above OR Mailing Address: Fax:	if owner is a company): City: Email Address:	State:	Zip:
	C.	Property Owner Name (If different from above): _			
		Mailing Address:			
	0-	Phone:Fax:			
III.		mprehensive Stormwater Pollution Prevention C-SWPPP Preparer Name:	-		
	B.	Registered Professional	ape Architect Tier B Land	d Surveyor S. C. Re	egistration #: DA # :
		Company/Firm Name: Mailing Address: Fax: Fax:	City: Email Address:		
IV.		ect/Site Information			Change of Information
		Type of Construction Activity(ies) (Select ALL that Commercial Industrial Institute Residential: Single-family Residential Site Preparation (No New Impervious Area) Site Address/Location (street address, nearest inte	itutional Mass Grac II: Multi-family Multi- Other (Specify)	ling Linear use (Commercial	Utility/Infrastructure & Residential)
		City/Town (If in limits): Latitude:° N Longitude:°_	' W (Source): GF	PS Web Site:	
		Tax Map Number (s) (List all):			
	DHE	C 2617 (10/2012)			

	Is this site located on Indian Land? Proposed Start Date:			Comple	ation Date:					
D. Е.	Disturbed Area (nearest tenth of an acre		oposed	To	tal Area (ac	:res):				
F.	Modification Only:(nearest tenth of an acre): Disturbed Area: Current (Approved) Area:									
	Disturbed Area Change (Increase Only): Total Disturbed Area (After Change):									
G.										
	LCP/ Overall Development Name: _									
	Previous State Permit/File Number: _						Ū			
H. I.	Any Flooding Problems exist downstre flooding problems and applicable floodw Active S.C. DHEC Warning Notice, No	ay/flood tice to	d zoné in Comply	formation or Notic	n in the C-SWI ce of Violation	PPP). on for th	nis site or	LCP?	□Yes □No	
J.	List Relevant State and Federal Enviro USACOE , Nationwide , etc.). If None ,			ts or App	orovals app	lied for	or obtain	ed for	this site (e.g., F	RCRA,
K.	Any Waiver(s)/Variances/Exceptions Justifications in the C-SWPPP for each pro	posed re	equest).	-		-			-	t and
	Small Construction Activity Waiver If yes, Identify requested waiver:	r(s) Fror] Rainfa	n NPDES all Erosivi	Spermit ty Waive	ting (Section er 🔲 TMDL	1.4 & Ap Waiver	pendix B) Equi	? [] valent	Yes No Analysis Waive	er
	2. Detention Waiver (72-302(B)?	Yes [] No 3	. Other	(Specify):					
/ate	erbody Information (Attach additiona	l sheet(s) as need	ded)					Change of Info	rmation
	ceiving Waterbody(s) (RWB) Information									
stor	mwater discharges will drain. If storm	water c	ischarg	<u>es drain</u>	to multiple					
1.	Name of Receiving Waterbodies (RWE	3)					Distance WB (feet)		3. Classifica RWB	tion of
a.	Nearest:						(
b.	Next Nearest:									
C.	Coastal Zone ONLY: Coastal Receiving	Water (C							Not Applic	:able
	Other Waterbodies:		,						Пострые	
	ters of the U.S. / State Information (Atta	ach add	ditional sh	neet(s) as	needed)			ļ		
	ters of the U.S./ State		1. On the		2. Deline		3. Impa	acts?	4. Amount of	imnact
	urisdictional wetlands		Yes		Identifi		□Yes		AC	Праск
				_			+=			
	lon-jurisdictional wetlands		∐Yes		Yes [_	□Yes	_	Ac	F +
	Other Water(s):		Yes		☐Yes ☐	No	☐Yes		Ac	_ Feet
	Coastal Zone ONLY: Direct Critical Area		□Yes		Yes [□Yes		Ac	_ Feet
	yes for impacts in B.3, describe each neral Permit) and certifications that ha								ationwide Perm	nit, DHE
S.C	C. Navigable Waters (SCNW) Informati	on (Sed	ction 2.6	. 5) The [Department v	vill addre	ess any issu	ues rela	ated to State Nav	vigable
	ers' Program under SC Regulation 19-450 c ification. (Attach additional sheet(s) as ne		e review	of the C	-SWPPP for ac	ctivities th	nat will <u>NC</u>	<u>)T</u> requ	ire a 404 permit c	or a 401
1.	Are S. C. Navigable Waters (SCNW) o									
	a. If no, do not complete this question. Fb. If yes, provide the name of S.C. No.									
2.	If yes for C.1, will construction activitiently yes, describe SCNW activities (e.g., r	es cross	over or	occur i	n, under, or	thru the				ınd
	proceed to Section C.3:									
	Identify permits providing coverage of									
_	ermits/Certifications . DHEC General/ Other DHEC Permit	Permi	t or Cen	ification	NO. Corr	espondii	ng Cover	ea SC	NW Activity(ies)
b	. USACOE 404 Permit or 401									
	Certification . SCNW Permit					II Activiti	ies or \square	Some A	Activities (Describ	pe):
[If applied for or issued, identify Date							2011101		,.
a	pplied for or issued:									
d	. If a SCNW Permit has <u>NOT</u> been application of the SCNW and asso									
	·	Sidicu	activitie	.s. 11 ICIU	ac a acsonp	AGII OI		Jou at	Caviacs off tills	γιαι I.
IEC 2	2617 (10/2012))									

a. Name of Nearest DHEC	d Waterbodie	es								
	Water Quality	Monitoring	b. Is this WG	MS(s)	c. List	the	d. W	ill any		e. If yes for d
stations (WQMS)(s) that re			listed on the		pollut			tants caus		list the "USE
our construction site and/or thru an MS4 and the		<u>current</u> 303(fied as		mpairmen		SUPPORT"	
Name of the Correspondir			No, procee			SES" of		ent in you		impairment(s)
Nearest DHEC WQMS(s)	Corresponding	ng	Section 2 of		the .			construc	tion	affected by the
	Waterbody		If Yes, comp	olete items				nwater		pollutant(s) identified in c.
			c thru f.	.				narges?		iuenunea in c.
				No			□Y€		10	
				No			□Ye		10	
				No			□Y€		10	
. If yes for d above, wil cause further WQS violo NOTE: If no for f, this sit	ations for the i	mpairment(s	s) listed in c	? ☐Yes	☐ No			ges will <u>I</u>	NOT o	contribute to
2. TMDL Impaired Water		ble for cover	age onder	ilie COI).	300 11131	100110113.				
a. Name of Nearest DHEC	b. Has a	TMDL(s) been	c. If ye :	s for b.	d. If ves	for b, has		e. If no f o	or d (N	Not Attained),
Nater Quality Monitoring		ed for this		ollutants		dard bee				ants causing th
Stations (WQMS)(s) that	WQMS(s) ś	are liste	ed as	"ATTAIN	ED" or "		impairm	ent be	e present in yo
eceives stormwater from	If No, ide	entify as such	"CAUSE	l I		ported" f	or	site's co	nstruc	tion stormwate
our construction site and		nd proceed to			the impo	airment(s)	Ś	discharg	jes?	
hru an MS4?		VI. If Yes,	impairm	ent?						
		e items c thru	f							
	of this ta	_								
	□Yes	No			Yes	☐ No		Yes	∐ No	
	□Yes	☐ No			Yes	☐ No		Yes		
	□Yes	□No			Yes	☐ No		Yes		0
. If yes for e above, are y o	our discharges	consistent with	n the assump	tions and re	quireme	ents of the	TMDL	(s)? 🔲	Yes	□No
NOTE: If no for f, this sit	le is NOT eligi	ble for cover	age under	the CGP).	See Inst	ructions.				
Signatures and Certi	$\overline{fications} DC$	NOT SIGN	IN BLACK I	NK! Read	the Cer	tifications	belov	w (in enti	rety).	Provide date,
of my knowledge and				th the rec	uiremer	nts of Title	e 48,	Chapte	r 14 c	
of my knowledge and Laws of SC, 1976 as a terms and conditions of Printed Name of C-SW PRIMARY PERMITTEE: "under penalty of law	preparer I or I (on behithat this doci	Suant to Reg "(This should Signal alf of my colument and a	gulation 72- d be the per ature of C-S mpany and all attachm	th the rectago et se reson identification identific	uiremer q. (if ap fied in S ————————————————————————————————————	nts of Title oplicable ection III ection III and agen	• 48, and and a 48, and a	Chapte and in ac	r 14 c cord tion t	of the Code of ance with the a
of my knowledge and Laws of SC, 1976 as a terms and conditions of terms and conditions of terms and conditions of the C-SW PRIMARY PERMITTEE: "under penalty of law accordance with a information submitted directly responsible fo belief, true, accurate, conditions of the C-S' information, including "I or I (on behalf of m land-disturbing constru	PPP Preparer I or I (on behathat this document of system designates). Based on any gathering the and complewere and complewere possibility y company couction and as	Signal to Regard This should Signal of my colument and a gned to asset in the information of the I understated and its contrassociated according to the sociated according to	ature of C-S mpany and all attachm cure that co the persor on, the info and that Di am aware mprisonme actors and tivity pertain	WPPP Prepared its control of the con	uiremer q. (if ap fied in S parer actors a prepar personna personn	nts of Title pplicable pection III agen red unde el prope manage d is, to te actions ignifican lations." ase may all be actions	s. C. its), corrections in the branch per may be, coom	Registra is the condition of the conditi	r 14 c cord dise non or and n, or ny kn en if for su reby pursi	the Code of the terms are obtained to and the total code of the terms are obtained to and the code of
of my knowledge and Laws of SC, 1976 as a terms and conditions of terms and conditions of terms and conditions of terms and conditions of the C-SW PRIMARY PERMITTEE: "under penalty of law accordance with a information submitted directly responsible fo belief, true, accurate, conditions of the C-S' information, including "I or I (on behalf of m land-disturbing construkeeping with the terms will be assigned to the Health and Environme times for the purpose inspections following signatory authority informations of the afore	PPP Preparer I or I (on behind this document of scribing the system designated by the possibility of the pos	Signal for Regard (This should Signal of my colument and a gned to assing inquiry of the information of the and its control of the applications of the applications on of the lawing unders	ature of C-S mpany and all attachm aure that co the persor on, the info and that DI am aware mprisonme actors and tivity pertail peroved pla control. I h or the local during the and-disturbit	th the requision of the results were qualified particles on the results were qualified particles on the results were entry which contains and some entry growing to this course of the results of the res	uiremer q. (if ap fied in S parer actors a prepar personner person	ants of Title oplicable op	s. C. Its), cer my erly gethe be may certificate to the pand n 12:	Registra is the concept direction gather of the est of modern alties of the modern alties of the est of the polished by that a concept of the perfect of the perfect of the est of the est of the perfect of the est of the est of the perfect of the est of the es	rtion factor and and an area of the surface of the	the Code of ance with the ance with the ance with the ance with the apervision evaluate the those person to ance with the terms and another terms and consible person to ance and the site at another ance and the ance ance and the ance ance and the ance and the ance ance ance ance and the ance ance and the ance ance ance ance ance ance ance anc
of my knowledge and Laws of SC, 1976 as a terms and conditions of terms and conditions of terms and conditions of terms and conditions of the C-SW PRIMARY PERMITTEE: "under penalty of law accordance with a information submitted directly responsible for belief, true, accurate, conditions of the C-S' information, including "I or I (on behalf of m land-disturbing construkteeping with the terms will be assigned to the Health and Environme times for the purpose inspections following signatory authority informations of the purpose inspections following signatory authority information in the purpose inspections following signatory authority information in the purpose in the purpo	PPP Preparer I or I (on behathat this document of scriber designation). Based on any gathering the and completive project for and condition of the possibility of the project for and condition of the project for the project for the completion of the project for the completion of the project for the p	Signal for Regard (This should Signal of my colument and a gned to assing inquiry of the information of the and its control of the applications of the applications on of the lawing unders	ature of C-S mpany and all attachm aure that co the persor on, the info and that DI am aware mprisonme actors and tivity pertail peroved pla control. I h or the local during the and-disturbit	th the requision of the results were qualified particles on the results were qualified particles on the results were entry which contains and some entry growing to this course of the results of the res	uiremer q. (if ap fied in S oarer actors a prepar personner ons who ubmitted cement re are s ving vio as the c s site sh cR 10000 nt auth hating ag of consi	ants of Title oplicable op	s. C. Its), cer my erly gethe be may certificate to the pand n 12:	Registra is the concept direction gather of the est of modern alties of the modern alties of the est of the polished by that a concept of the perfect of the perfect of the est of the est of the perfect of the est of the est of the perfect of the est of the es	rtion factor and and an area of the surface of the	the Code of ance with the ance with the ance with the ance with the apervision evaluate the those person to ance with the terms and another terms and consible person to ance and the site at another ance and the ance ance and the ance ance and the ance and the ance ance ance ance and the ance ance and the ance ance ance ance ance ance ance anc
of my knowledge and Laws of SC, 1976 as a terms and conditions of the C-SW PRIMARY PERMITTEE: "under penalty of law accordance with a information submitted directly responsible for belief, true, accurate, conditions of the C-S' information, including "I or I (on behalf of mandedisturbing construkteeping with the terms will be assigned to the Health and Environme times for the purpose inspections following signatory authority informations of the afore	PPP Preparer I or I (on behathat this document of system designates). Based on any gathering the and completing was and condition and as and condition and completing properties of on site the completing the completing of the completing of the completing premation.) However, and the completing of the	Signal for Regard (This should Signal of my colument and a gned to assing inquiry of the information of the and its control of the applications of the applications on of the lawing unders	ature of C-S mpany and all attachm aure that co the persor on, the info and that DI am aware mprisonme actors and tivity pertail peroved pla control. I h or the local during the and-disturbit	th the requision of the reson identification is the reson identified person identified person in the reson identified in the r	uiremer q. (if ap fied in S parer actors a prepar personner person	ants of Title oplicable op	s. C. Its), cer my erly gethe be may certificate to the pand n 12:	Registra is the concept direction gather of the est of modern alties of the modern alties of the est of the modern alties of the est	rtion factor and and an area of the surface of the	the Code ance with the cance with the cance with the cance with the cance with those person and cance with the terms are carried to and consible person consible person to the site at a maintenance (Reg. 61-9 f

NPDES CGP FEE SCHEDULE A

(All Counties EXCEPT Beaufort, Berkeley, Charleston, Colleton, Dorchester, Georgetown, Horry, and Jasper)

The schedule should be attached to DHEC Form 2617. Do not send payment in window envelope. **DO NOT MAIL CASH.**DHEC will notify the Project Owner/ Operator if the submitted check or credit card payment cannot be processed. **The review clock will start when acceptable payment is received.**

1. Identify (√) the Project Review Type(s) Enter NPDES Coverage Fee of \$125 in the right-hand column if any of the following project/re types apply to this application. Proceed to Item 2.	view	(√)	NPDES Coverage Fee
a. Project or LCP (Item IV.G) that will ultimately disturb one (1) acre or more Note: If your project will ultimately disturb less than one (1) acre AND is NOT a part of a Larger Common Plan, coverage under SCR100000 is not required; see http://www.scdhec.gov/administration/library/d-2628.pdf (Notification Form for Sites Disturbin Less Than 1-Acre Not Part of a Larger Common Plan, Non-Coastal County"	QQ		\$ 00
b. New Owner/Operator (Transfer of Ownership)/Company Name Change			
(\$125 NPDES Coverage fee is required by the Department for Transfers of Ownership and Company Name Char	nges)		
c. Unpermitted Ongoing Project or Late Notification			
d. MS4 Project Review (Item I.A and I.B) (\$125 payable to Department thru MS4 Reviewer)			
e. Other (Specify):			
O Delevertee the Destruction France			
2. Determine the Project Review Fees (Review fees cannot exceed \$2000 for a project)			D
PROJECT OR LCP THAT WILL ULTIMATELY DISTRUB ONE (1) ACRE OR MORE		(√)	Review Fees
a. Enter the disturbed area (Item IV.E) for this project. Proceed to Items 2.b and 2.c.			est tenth of an acre)
b. Will this project or LCP (Item IV.G) ultimately disturb more than 1.0 acres		es No	
c. Is this project exempt from S. C. Reg. 72-300 et seq.?		es No	
 If this project will not ultimately disturb more than 1.0 acre, and is not part of an LCP, your project is au permit and the NPDES coverage fee and review fee are not required. See the BOW-SPWS for "Less That Coastal Counties". 			
2. If this project will ultimately disturb more than 1.0 acre, proceed to Item 2.d.			
d. Enter the project review fees (based on \$100/disturbed area) in the right-hand co. (Multiply the disturbed area (Item 2.a) by \$100/disturbed area). If the disturbed area for this 2.a.) totals 20.0 acres or more, enter \$2000 in the right-hand column. Review fees cannot exceed \$200 acres or more.	proje		\$ 00
3. Total Required Fees Add the values in the right-hand columns of Items 1 and 2.d. Proceed to (The Department will not review this project until all required fees are received).	Item 4		\$000
4. Identify the Method of Payment: Payment by Check: Attach a signed and dated check payable to S.C. DHEC to the front of this Fee Please note that all checks must be less than 30 days old and must be for the entire Payment by Credit Card: (Check here if you wish to pay via credit card using the of The Department will contact you to provide instructions and the invoice number Please provide an e-mail address where the invoice number may be sent:	tire re n-line r nece	quired fee payment s essary for o	ystem).
For official use only: Invoice Number			
DHEC 2617 (10/2012)			

NPDES CGP FEE SCHEDULE B

(ONLY for Beaufort, Berkeley, Charleston, Colleton, Dorchester, Georgetown, Horry, and Jasper Counties)
Submit payment for NPDES Coverage fees only to DHEC.

the Project Owner/ Operator if the check or credit card payment cannot be processed. The revieusment is received and after the project is deemed consistent with the S.C. Coastal Zone Manager	w clock	will star	
 Identify (√) the <u>Project/Review Types</u> (NOTE: You may <u>ONLY</u> select Item 1.a <u>OR</u> 1.b BELOW). Enter NPDES coverage fee of \$125 in the righ hand column if <u>any</u> of the following project/review types apply to this application. <u>Proceed to Item</u> 	ht-	(√)	NPDES Coverage Fee(s)
a. Project or LCP that is located within ½ mile of CRW (Item V.A) that will ultimately disturb than 0.5 acres (if select a, do not select b) b. Project or LCP that is NOT located within ½ mile of CRW (Item V.A) that will ultimately disturbed.	more		
one (1) acre or more (if select b, do not select a)	SIOID		
c. New Owner/Operator (Transfer of Ownership)/Company Name Change (\$125 NPDES Coverage fee is required by the Department for Transfers of Ownership and Company Name C	hanges)		\$ 00
d. Unpermitted Ongoing Project or Late Notification e. MS4 Project Review (Item I.A and I.B)			
f. Other (Specify):		\dashv	
2. Determine the Project Review Fees (Review fees cannot exceed \$2000 for a project).			
NOTE: COMPLETE ITEM 2.a BELOW. COMPLETE EITHER SECTION 3 OR SECTION 4. DO NOT CO	MPLETE BO	OTH SEC	CTIONS.
a. Enter the disturbed area (Item IV.E) for this project. Proceed to Item 3 <u>OR</u> Item 4.	(ne	earest	tenth of an acre)
3. PROJECT OR LCP LOCATED WITHIN ½ MILE OF A CRW (ITEM V.A)	(√)		Review Fees
a. Will this project or LCP (Item IV.G) ultimately disturb more than 0.5 acres?	□Yes	□No	
b. Is this project exempt from S. C. Reg. 72-300 et seq.?	□Yes	□No	
 If this project will NOT ultimately disturb more than 0.5 acres and is not part of an LCP, your projet permit and the NPDES coverage fee and review fee are not required. See section 1.3.1.B. See the Land Disturbance - Coastal Counties". 			
2. If this project or LCP will ultimately disturb more than 0.5 acres, proceed to Item 3.c.			
c. Enter the project review fees (based on \$100/ disturbed acre) in the right-hand count the disturbed area (Item 2.a.) by \$100/ disturbed area). If the disturbed area for this project (Item 2.a.) tot more, enter \$2000 in the right-hand column. Review fees cannot exceed \$2000 for a project. Proceed to	als 20.0 ac		\$ 00
d. Total Required Fees (Coastal Project located WITHIN ½ mile of a CRW (Item V.A)			
Add the values in the right-hand columns of Items 1 and 3.c. (The Department will not review this required fees are received). Proceed to Item 5 .		ntil all	\$ 00
4. PROJECT OR LCP NOT LOCATED WITHIN ½ MILE OF A CRW (ITEM V.A)	(√)		Review Fees
a. Will this project or LCP (Item IV.G) ultimately disturb one (1) acre or more?	Yes		
 b. Is this project exempt from S. C. Reg. 72-300 et seq.? 1. If this project will NOT ultimately disturb one (1) acre or more, and is not part of an LCP, coverage the BOW-SPWS for "Less Than 1-Acre of Land Disturbance - Coastal Counties". 2. If this project or LCP will ultimately disturb one (1) acre or more, proceed to Item 4.c. 	☐Yes under SCI		is <u>NOT</u> required; see
c. Enter the project review fees (based on \$100/ disturbed acre) in the right-hand of the disturbed area (Item 2.a.) by \$100/disturbed area). If the disturbed area for this project (Item 2.a.) totals 2 enter \$2000 in the right-hand column. Review fees cannot exceed \$2000 for a project. Proceed to item 4.	0.0 acres o		\$ 00
d. Total Required Fees (Coastal Project NOT located WITHIN ½ mile of a CRW (Item Add the values in the right-hand columns of Items 1 and 4.c. (The Department will not review this prequired fees are received). Proceed to Item 5.	roject until		\$00
5. Identify the Method of Payment: Payment by Check: (Attach a signed and dated check)			
this fee schedule. All checks must be less than 30 days old and must be for the entire amount of required fees (Check here if you wish to pay via credit card using the on-line payment system). The Department will conta and the invoice number necessary for online payment. Please provide an e-mail address where the inv	ct you via	e-mail t	o provide instructions
For official use only: Invoice Number			
DHEC 2617 (10/2012)			

Instructions for Completing the Notice or Intent (NOI)

If you are uncertain whether you need to obtain coverage under the NPDES General Permit for Stormwater Discharges from Construction Activities, SCR100000 (CGP), if you cannot access the websites listed on the NOI and instructions, or if you have any other questions, contact the Stormwater Permitting Section (**SWP**) at (803) 898-4300 or Coastal Stormwater Permitting Section (**CSWP**) at (843) 953-0200. Projects located in the S.C. Coastal Zone (**SCCZ** – Beaufort, Berkeley, Charleston, Colleton, Dorchester, Georgetown, Horry, and Jasper counties) are reviewed by **CSWP**. Please see the Bureau of Water, Stormwater Permitting website (**BOW-SPWS**): http://www.scdhec.gov/environment/water/swater/ for guidance and additional information regarding the CGP.

Who Must File a NOI:

- If S.C. Department of Transportation (SCDOT) is the Primary Permittee (Owner/ Operator), this NOI form (Form 2617) should not be used.
- The Owner/ Operator of a single project or larger common plan for development or sale (LCP—see item IV.G of instructions) that will ultimately disturb 1 acre or more (all counties).
- In the **SCCZ**, the Owner/Operator of a single project or LCP that is located within ½ mile of a coastal receiving water (CRW) (See item V.A of the instructions) and will ultimately disturb more than 0.5 acres.
- See the **BOW-SPWS** for "Less Than 1-Acre of Land Disturbance Non-Coastal Counties" and "Less Than 1-Acre of Land Disturbance Coastal Counties".

Where to File:

See the BOW-SPWS for a current list of the areas that are reviewed by Municipal Separate Storm Sewer System (MS4) operators and entities that have delegated review authority. For projects in these areas, the initial submittal should be made to the MS4 operator; if initial submittal is made to DHEC for projects in these areas, the review process may be delayed. Please contact the appropriate entity for additional information and requirements; for example, the MS4 operator may require that a different application form be submitted. If a project crosses jurisdictional boundaries (e.g., sewer line in Greenville County and the city of Mauldin), then submittals to all appropriate MS4 operators, delegated entities, and DHEC must be coordinated.

Projects Located in the SCCZ	All Other Areas
S.C. DHEC—Bureau of Water	S.C.DHEC—Bureau of Water
Coastal Stormwater Permitting Section	Stormwater Permitting Section
1362 McMillan Ave., Suite 400	2600 Bull Street
Charleston, S.C. 29405	Columbia, SC 29201-1708

Submittal Package for SWP and CSWP:

- When DHEC performs a full technical review, you must include the original, signed NOI form, appropriate fee schedule (A or B) with required fees, one (1) copy of the Comprehensive Stormwater Pollution Prevention Plan (C-SWPPP), and one (1) copy of all other supporting documentation with the initial submittal. For projects in the non coastal counties disturbing greater than or equal to 1 acre and less than or equal to 2 acres, one (1) copy of the C-SWPPP and one (1) copy of supporting documentation can be submitted with the initial submittal. In the SCCZ, applications for Coastal Zone Consistency certification are to be filed with requests for NPDES construction coverage and will then be routed internally to the Office of Ocean and Coastal Resource Management (OCRM) for review. OCRM submittal requirements can be located at: http://www.scdhec.gov/environment/ocrm/czc.htm
- When a regulated MS4 or entity implementing Regulation 72-300 performs the technical review, you must include a copy of the MS4 approved NOI form or MS4 approved application, the \$125 NPDES fee, and one (1) copy of the MS4 approval. In the SCCZ, applications for Coastal Zone Consistency certification are to be filed with requests for NPDES construction coverage and will then be routed internally to OCRM for review.
- For projects ultimately disturbing more than 1 acres, the checklist must be completed and attached when DHEC reviews your C-SWPPP. In the SCCI, for projects ultimately disturbing more than 0.5 acres and located within ½ mile of a CRW, the checklist must be completed and attached. See BOW-SPWS for the most current version of the checklist. If this project will NOT ultimately disturb more than 0.5 acres (Coastal Counties) or more than 1.0 acre (Non-Coastal Counties) AND is not part of an LCP, your project is automatically covered under this permit and the NPDES coverage fee and review fee are not required. See the BOW-SPWS for "Less Than 1-Acre of Land Disturbance Non-Coastal Counties.
- For Modification projects where DHEC performs a technical review, see Section I of the instructions and Form B. Complete the applicable sections of the NOI Form. Complete the Form B Checklist. Submit an original, signed NOI form, appropriate fee schedule (C) with required fees, one (1) copy of SWPPP revisions, and one (1) copy of all other supporting documentation, including necessary engineering calculations. No review clock is required for Modification reviews.

Authorization to discharge is granted based on the timeframes specified in the table below. For project sites located in the SCCZ, the timeframes provided below do not commence until a Coastal Zone Consistency determination has been issued for the site.

Review Type	Allotted Review Time Frame
Regulated MS4 or entity implementing Regulation 72-300	7 business days of DHEC receipt of a complete NOI and fee payment.
DHEC (when construction site is subject to State C- SWPPP reviews)	20 business days of DHEC receipt of a complete NOI and fee payment.

S. C. Coastal Zone (SCCZ) Requirements:

DHEC 2617 (10/2012)

For projects that are located within ½ mile of a CRW and involve greater than 0.5 acres of land disturbance, a registered engineer, landscape architect, or Tier B surveyor must prepare, amend when necessary, certify, and stamp the C-SWPPP as required and allowed by the qualified individual's respective act and regulations. Regulation 72-307(C)(5)(g) establishes additional requirements for projects located in the SCCZ. The additional water quality measures are outlined in Chapter III, Section XIII of the South Carolina Coastal Zone Management Program, as refined available at http://www.scdhec.gov/environment/ocrm/czmp.htm

Fee Schedules:

Make sure to answer all applicable questions on the appropriate Fee Schedule. Complete Fee Schedule A for Non-Coastal projects; Schedule B for Coastal projects. Attach Form A, as required, for Transfer of Ownership. Attach Form B for major modifications to a prior approved project with Fee Schedule C if DHEC reviews your modification.

Office Mechanics and Filing:

The original NOI form for projects located outside of MS4 areas and supporting documentation will be kept in the Central Office files (hard copy or digitized copy) in accordance with the Retention Schedule.

Date: Enter today's date.

<u>Project/Site Name:</u> The Project/ Site Name should be a unique or distinguishing name (e.g., not Proposed Subdivision).

NOTE: DHEC must be notified in writing if the Project/ Site Name changes.

<u>County:</u> If the project is in multiple counties, list the county in which the majority of the site is located. If part of the project is in the <u>SCCZ</u>, then list the coastal county in which the majority of the site is located and submit the project to <u>CSWP</u>; see the "Where to File" section. List the other counties in which the site is located in the C-SWPPP.

<u>Prior Approved NPDES Permit Number</u> (Major Modification or Change of Information Only): Provide the NPDES permit number (SCR number) or File Number previously assigned to the project or LCP.

<u>Expedited Review Program (ERP)</u>: For additional information about ERP, see the ERP website http://www.scdhec.gov/environment/water/swater/expeditedReview.htm. DHEC will notify the Project Owner/ Operator if the project is selected for review in the ERP. There are additional required fees for participation in this program; these ERP fees should not be submitted until DHEC has notified the Project Owner/ Operator that the project was selected for participation in the ERP. In the SCCZ, please note that projects impacting Geographic Areas of Particular Concern (GAPCs) and/or wetlands may not eligible for participation. Consult OCRM staff.

- I. Notice of Intent (NOI) Application Type(s) (See Section 2.4 of CGP for submission deadlines and notification requirements)
 - A. **Project (Application) Type** Select **ALL** applicable application types that best describe your project or application. Section 2 of the Construction General Permit (CGP) may be reviewed for further information on each type of application listed in this section. As an example, if your project is one that is a new startup, then "New Project" should be selected. If your project is a new startup that will be located in Beaufort County, that will also be expedited, then "New Project", "OCRM Project Review", and "Expedited Review Program" should each be selected to describe your application. To determine if the project design is considered to be above regulatory requirements or Low Impact Development, see the "Expedited Review Standard Operating Procedures" document. If **none** of the application types listed in this section apply or clearly define the intent of your project, select "Other" and provide specific details that clearly describe the intent of your NOI application.

NOTE: DHEC must be notified in writing within fourteen (14) business days of a new Owner (person, lending institution, government institution, etc.) taking title to or ownership of a prior approved ongoing NPDES construction project/site. A new Property Owner must complete all applicable sections of Form A (Transfer of Ownership) and submit this form to the Department or respective MS4 with the NOI application. Written notification is also required when the Owner or Developer's company name changes for a prior approved construction permit.

NOTE: Major Modifications allowed by the Department are listed in Section 3.1.7 of the CGP. If your project is a major modification, complete Form B, Fee Schedule C, and applicable sections of the NOI per directions identified on Form B. Please note that Section V (Waterbody Information) of the prior approved NOI must be reviewed for changes prior to submitting any modification request to the Department. If changes have occurred, identify as Change of Information on the NOI form and provide the revised information in this section. Attach a detailed Narrative and revised C-SWPPP documents to the major modification request.

A. MS4 Reviewer and MS4 Operator - If this project is located inside a Municipal Separate Storm Sewer System (MS4) and must be reviewed and approved by a MS4 entity prior to submission to DHEC, then select "MS4 Project Review" as application type in Item A and provide the names of the entities that will perform the review and the MS4 Operator. Urbanized area boundary maps are available at http://cfpub.epa.gov/npdes/stormwater/urbanmapresult.cfm?state=SC. See the following website for information about MS4s: http://www.scdhec.gov/environment/water/swnsms4.htm. Note: Some MS4s have increased their review jurisdiction boundaries beyond the original urbanized area map. Please confirm with the appropriate MS4 regarding review jurisdiction.

II. Primary Permittee Information

Identify whether the Primary Permittee is a person or a company. If a company, identify if it is a lending institution or government entity. Provide the Employer Identification Number (EIN) as established by the U.S. Internal Revenue Service for the company. The EIN is commonly referred to as the taxpayer ID. If the company does not have an EIN (e.g., single member LLC, sole proprietorship). **DO NOT list a Social Security number**

- A. Primary Permittee Name Provide the complete, legal name of the person or entity (company) that will be the Primary Permittee (Owner/Operator, O/O) for the project. If a person, provide the Title or Position. If a company, provide the complete, legal name of the company. Do not list the D/B/A (Doing Business As) name.

 NOTE: If S.C. Department of Transportation (SCDOT) is the O/O, this NOI form (Form 2617) should NOT be used.

 Provide the complete mailing address of the person/company identified in II.A as the Primary Permittee.
- **B.** Contact/ODSA Name Complete if different from II. A or O/O is a company. Provide the complete legal name of the person identified as the Contact or Operator of Daily Site Activities (ODSA) for the project. This can be someone other than the person that has signatory authority for the company. Often the Contact person is also referred to as the ODSA. Provide the complete mailing address for the person, other than the permittee, the Department may contact. This address can be different from the mailing address entered for the O/O.
- C. Property Owner Name If different from II.A or B, list the complete, legal name of the current Property Owner(s) of the site. Enter the complete mailing address for the Property Owner. <u>NPDES coverage will be issued to the Primary Permittee identified in Section II.A, not the Property Owner, unless same entity.</u> If there are multiple Property Owners, attach additional sheets with all information requested in Section II.C.

III. Comprehensive Stormwater Pollution Prevention Plan (C-SWPPP) Preparer Information

- A. C-SWPPP Preparer Name Provide the name of the C-SWPPP Preparer for this project.
- B. Registered Professional Identify whether the C-SWPPP Preparer is a Registered South Carolina Professional Engineer, Tier B Surveyor, or Landscape Architect. For projects disturbing more than 2 acres, the C-SWPPP preparer must be one of the listed professionals or federal government employee as described in Title 40, Chapter 22, and as required and allowed by the qualified individual's respective act and regulations. In the SCCZ, projects that are located within ½ mile of a CRW and that involve greater than 0.5 acres of land disturbance, the C-SWPPP preparer must be one of the listed professionals or federal government employee as described in Title 40, Chapter 22, and as required and allowed by the qualified individual's respective act and regulations.
- C. Company/Firm Name Provide the complete, legal name of the company and S.C. Certificate of Authorization (S.C. COA number). Enter the complete mailing address. DHEC may contact the C-SWPPP Preparer via email. See the following websites for information about COA requirements for Landscape Architecture firms http://www.dnr.sc.gov/land/LandscArch/LAlicense.html and Engineering and Surveying firms http://www.llr.state.sc.us/POL/Engineers/. Enter N/A for S.C. COA if the firm is not required to have a COA.

IV. Project/Site Information

- A. Type of Construction Activity (ies) Select ALL activity types that best describe the development proposed for the site. "Institutional" includes schools and other publicly owned projects, except linear projects. "Site Preparation" includes clearing, grubbing, and grading only; no new impervious areas should be proposed if this activity type is selected. If none describe the development, then select "Other" and list the activity.
- **B.** Site Address/Location List the site address. If the site address is unknown, list the road name(s) on which the site is located, the nearest intersection, or other detailed description of the site location. List a city/town only if the site is within the city/ town limits. List zip code (if known). Provide the latitude/longitude and tax map numbers. See the following website for assistance in obtaining latitude/ longitude coordinates: http://www.epa.gov/tri/report/siting-tool/index.htm. Latitude (from 32° to 35°) and longitude (-78° to -83°) should be for the center of the site. Minutes (') and seconds (") should be from 0 to 59. Identify the lat/long data source.
- C. Indian Lands Identify if this site is located on Indian lands.
- D. Proposed Start Date/Completion Date Provide proposed project start and completion dates.
- E. Disturbed Area/Total Area Enter the disturbed area for the project and the total area for the site. The disturbed areas must be rounded to the nearest tenth of an acre. For subdivisions, if the exact build-out is not known, the disturbed area can be estimated using the following equation:
 - Disturbed area = 2(Maximum Footprint of House)(# of lots) + Road/ Right-of-Way areas + Other easements/ disturbance. NOTE: Provide written notification if the actual disturbed area exceeds the disturbed area on the approved NOI.
- **F.** Modification Only: Change to Disturbed Area If your modification to a prior approved project will increase or decrease the disturbed area, complete this section and see Section I of the Instructions. Enter the current approved disturbed area and proposed increase (+) or decrease (-) to the disturbed area. If no change, enter 0.0. Enter the new total disturbed area (after change). Round each entry to the nearest tenth of an acre.
- G. Larger Common Plan for Development or Sale (LCP) The plan in LCP is "broadly defined as any announcement or piece of documentation (including a sign, public notice or hearing, sales pitch, advertisement, drawing, permit application, zoning request, computer design, etc.) or physical demarcation (including boundary signs, lot stakes, surveyor markings, etc.) indicating construction activities may occur on a specific plot." [63 Federal Register No. 128, July 6, Page 6 1998, p. 36491] For example, if master calculations have been prepared and/ or submitted for an entire site, then all phases and parcels at that site would be considered part of an LCP. If the site is part of a subdivision, industrial park, commercial park, etc., then it is considered to be part of an LCP. List a unique, distinguishing LCP/ Overall Development name. This name should not reference a specific phase. This LCP/ Overall Development name should also be listed on all NOIs for future projects that are part of this LCP, including subsequent phases. Check the box if this is the first phase of the LCP. List the previous state permit/ file number and previous NPDES coverage number if applicable. (DO NOT enter SCR100000). If not known, contact the Department for assistance.

- H. Flooding Problems Identify whether flooding problems exist on the site, or downstream or adjacent to the site. If yes, provide detailed explanation of the extent and impact in your C-SWPPP. NOTE: All C-SWPPP applications must include a Floodway Map/FEMA Flood Insurance Map (See Checklist) with an outline of the project boundary on the map. NOTE: The Department does not regulate the placement of fill in floodplains. Contact local city or county official.
- I. Active S. C. DHEC Warning Notice/Notice to Comply/Notice of Violation Select yes if DHEC has issued a Warning Notice, Notice to Comply, or Notice of Violation for the site or any site within the LCP. Provide additional information about the Notice (e.g., Order number) and a copy of correspondence with DHEC regarding the Notice in your C-SWPPP.
- J. State and Federal Environmental Permits or Approvals List relevant state and federal permits applied for. See §122.21(f) of S.C. Regulation 61-9 http://www.scdhec.gov/environment/water/regs/r61-9.pdf for a list of permits, approvals, and programs that should be considered. If inaccurate, NPDES coverage may be invalid.
- **K. Waiver(s)** Identify any waivers requested for your project or construction site. Provide details and required justifications in the C-SWPPP.

V. Waterbody Information

A. Receiving Waterbody(s) (RWB) Information

- 1. The **Nearest** receiving waterbody (RWB) is the nearest Waters of the State (WoS). See definition in § 122.2 of S.C. Regulation 61-9 http://www.scdhec.gov/environment/water/regs/r61-9.pdf to which the site's stormwater discharges will drain. The nearest RWB must be listed in reference to a named waterbody, if the RWB is unnamed. For example, if the site's stormwater discharges drain to a stream on the site, then the nearest RWB would be the stream. If the stream is not named, then determine the nearest named waterbody (e.g., Grove Creek) into which the stream will flow and list the nearest RWB as a tributary to the named waterbody (e.g., Tributary to Grove Creek). Then, the **Next Nearest** named RWB would be Grove Creek. If the site's stormwater discharges drain to multiple waterbodies, then list all such waterbodies; attach additional sheets. If necessary.
- 2. Provide the **distance**, in feet to each receiving waterbody.
- 3. Provide the classification for each named waterbody. See S.C. Regulation 61-69 (http://www.scdhec.gov/environment/water/regs/r61-69.pdf) for a list of classifications of waterbodies within S.C. If the nearest RWB is unnamed, then search the document for the nearest named RWB. If the nearest, named RWB is not listed, then continue searching the document for the next, named waterbody, proceeding downstream from the site. For example, a site in Anderson County drains to a tributary of Hornbuckle Creek, then to Hornbuckle Creek, then to Middle Branch, and then to Brushy Creek/ Big Brushy Creek. First, search the document for Hornbuckle Creek, then Middle Branch, then Brushy Creek. Because there are 3 listings for Brushy Creek, the next, named waterbody (Saluda River) must be determined. Note that the county for this record for Brushy Creek is listed as Pickens because the headwaters of Brushy Creek are in Pickens County. The classification of the tributary to Hornbuckle Creek is "FW—Freshwaters".
- 4. SCCZ Only: Provide the Coastal Receiving Water (CRW) to which the site's stormwater discharges will drain. This distance is used to determine permitting requirements. Coastal Receiving Water is defined as a receiving water body as defined in the <u>Policies and Procedures of the South Carolina Coastal Zone Management Program</u>, updated July 1995. This includes all regularly tidally influenced salt and fresh water marsh areas, all lakes or ponds which are used primarily for public recreation or a public drinking water supply, and other water bodies within the coastal zone, excluding wetlands, swamps, ditches and stormwater management ponds which are not contiguous via an outfall or similar structure with a tidal water body.
- 5. Provide the distance, in feet to the CRW. Classification of RWB is not applicable for CRW.
- B. Waters of the U. S. /State Information (See Section 2.6.2 thru 2.6.6 of the CGP)
 - 1. Complete the "**On the Site**?" column for items a-d. If yes is selected for that column, then the next 3 columns must be completed. If there are other waters of the U.S./ State (WoS) on the site not listed in items a and b (e.g., stream, river, lake, pond), then list those in item c. Jurisdictional wetlands are under ACOE jurisdiction.
 - 2. **Delineation** means identification by U.S. Army Corps of Engineers (USACOE) or wetlands consultant. Also, see the checklist for information about delineation requirements. If there are WoS within 100' of the disturbed area that were not delineated/identified, then explain this in the narrative; this includes WoS that are not on the project site but are within 100' of the disturbed area. **For Direct Critical Area in the SCCZ**, delineation means identification by OCRM or wetlands consultant. OCRM staff may require identification of Direct Critical Area by OCRM staff as part of its Coastal Zone Consistency review.
 - 3. Impacts If construction activities will occur in and/ or will impact WoS, then select yes for "Impacts?"
 - 4. Amount of Impacts List the amount of impacts to WoS. Provide an additional, separate plan sheet that shows all WoS on the site and the impacted areas. If there are proposed impacts to WoS, please contact USACOE (866-329-8187) and S.C. DHEC Water Quality Certification, Standards & Wetlands Programs Section (803-898-4300) to determine additional requirements before submitting this NOI. In the SCCZ, also contact S.C. DHEC OCRM Wetlands Section (843-953-0200). Please note that it is the Project Owner/ Operator's responsibility to ensure that all WoS are shown and identified in the C-SWPPP. See Sections 2.6
 - 6. If yes for impacts in B.3, describe each impact and activity, and list all permits (e.g., U.S. Army Corps of Engineers (USACOE) Nationwide Permit, DHEC General Permit) and certifications that have been applied for or obtained for each impact. Describe the activity(s), whether the impact is permanent or temporary, and any other relevant information. Provide a copy of all permits and certifications for and correspondence with USACOE and DHEC for the impacts. Include all plats referenced in the permits or correspondence.

C. S. C. Navigable Waters (SCNW) Information

- . Are SCNW on the site? See http://www.scdhec.gov/environment/water/navwater.htm for the definition of SCNW and other information related to SCNW. Or, contact S.C. DHEC Water Quality Certification, Standards & Wetlands Programs Section at (803) 898-4300 for assistance determining the navigability of the waters on your site or with questions related to SCNW. If yes to C.1, list the name of the SCNW. If the SCNW is not named, then provide a description that references the nearest, named waterbody (e.g., tributary to Grove Creek). If no to C.1, do not complete questions C.2 thru C.3 of this section.
- 2. If yes to C.1 and construction activities proposed by your project will cross over or occur in, under, or thru the SCNW, describe SCNW activities (e.g., road crossing, sub-aqueous utility line, temporary or permanent structures, etc.). This includes temporary and permanent crossings with roads, utility lines, etc.
- 3. Identify permits providing SCNW Activity(ies) coverages for your site.
 - a. Identify proposed activities covered under a DHEC General Permit or other DHEC permit. Identify permit number(s) and corresponding activities covered under each. See the following website for a list of DHEC General Permits for activities in some SCNW: http://www.scdhec.gov/environment/water/docs/gp/gp.xls. See the "Notes" column to determine what types of activities are covered under each permit.
 - b. Identify **USACOE 404 Permit or 401 Certification** issued for the site. Identify permit number(s) or certification(s) and corresponding activities covered under each.
 - c. If applicable, identify the date the **SCNW permit** was applied for. Identify whether the permit applied for will cover <u>ALL</u> activities listed in C.2 of <u>some</u> activities listed in C.2. List covered activities.
 - d. If a SCNW permit has <u>NOT</u> already been applied for or issued for all of the activities in SCNW for this site, then those activities and conditions can be addressed during the review of the C-SWPPP, and a separate State Navigable Waters permit is not required. Provide an additional plan sheet with plan and profile views (drawn to scale) of SCNW and associated activities; include activities description on the plan sheet.

D. Impaired Waterbodies Information (Section 3.2.12)

NOTE: The TMDL, 303(d), and Non-Point Source water quality tool is a mapping system showing detailed information on WQMS locations, water quality status, and much more. The tool is available at the following website along with instructions for using the tool: http://www.scdhec.gov/environment/water/tmdl/.

In the SCCZ, list the nearest upstream and downstream DHEC WQMS(s) and corresponding waterbody(ies). Additionally, shellfish stations only monitor for Fecal coliform bacteria. Include both the nearest shellfish monitoring station(s) and full WQMS(s) on the NOI for both upstream and downstream locations when shellfish monitoring stations are present. If a shellfish monitoring site is not present then you only need to list the full WQMS(s). When a shellfish monitoring station is present, everything but Fecal coliform bacteria needs to be assessed at the full WQMS(s). Shellfish monitoring stations begin with numbers and full WQMS(s) begin with letters.

1. 303(d) Listed Impaired Waterbodies

- a. List the nearest SCDHEC Water Quality Monitoring Station(s) to which the site's construction stormwater discharges will drain and its corresponding waterbody. See the following website for the most current 303(d) List for Impaired Waters and related information: http://www.scdhec.gov/environment/water/tmdl/. NOTE: DHEC has determined that construction SW discharges are expected to contain pollutants causing the following impairments: TURBIDITY, BIO (Macroinvertebrate), TP (Total Phosphorus), TN (Total Nitrogen), Chlorophyll-a, and FC (Fecal coliform) in Shellfish Harvesting Waters in the SCCZ. Carefully evaluate whether the site's construction SW discharges will contain any pollutants causing other impairments not explicitly listed above. You should also consider previous land uses at the site in answering this question. For example, if the previous land use was a copper processing facility and the impairment at the nearest WQMS is copper, then you should carefully evaluate whether the site's construction SW discharges would contain copper.
- b. Identify whether this **WQMS** is listed on the most current 303(d) List. The 303(d) list is available in Microsoft Excel and Adobe Reader formats. WQMS locations are available for each watershed at the website provided in 1.a as well using the **TMDL**, 303(d), and **Non-Point Source water quality tool**. To search the 303(d) list to determine whether a WQMS is listed, select "Edit" from the top toolbar of your web browser. Then, select "Find". Enter the WQMS exactly as listed on the map and hit enter. If none of the WQMS(s) are found, then select "No" and proceed to item **V.D.2** (TMDL Impaired Waterbodies). If any of the WQMS(s) are found, then select "Yes" and proceed to item c.
- c. **If yes for b**, list the impairment(s) or pollutants identified as cause(s) of the impairment (see last column labeled "CAUSE") for the WQMS(s) and proceed to item **d**.
- d. Identify whether the site's stormwater discharges contain any pollutants causing the impairment(s). If no for d, proceed to item V.D.2 (TMDL Impaired Waterbodies). If yes to d and the receiving water is listed on the most current 303(d) List of Impaired Waters for a sediment or a sediment-related parameter, BIO (macroinvertebrate), turbidity, Total Phosphorous, Total Nitrogen, Chlorophyll-a, or Fecal coliform in Shellfish Harvesting Waters in the SCCZ. You must carefully evaluate all selected BMPs and their performance to ensure that the construction site's Stormwater discharges will not contribute to or cause a violation of water quality standards. If yes for d and the disturbed area is less than 25 acres, include an evaluation of the Best Management Practices (BMPs) proposed for the site as described in Section 3.2.12.B(I) of the CGP in the C-SWPPP. If yes for d and the disturbed area is greater than or equal to 25 acres, then provide a written qualitative and quantitative assessment of the BMPs proposed in the C-SWPPP for the site as

- described in section 3.2.12.B(II) of the CGP. For more information on this subject, please see the DHEC publication entitled "Antidegradation for Activities Contributing to NonPoint Source Pollution to Impaired Waters." This publication can be downloaded at the following DHEC WEB site www.scdhec.gov/eqc/water/pubs/antidegnps.pdf.
- e. <u>If yes to d</u>, <u>list the "USE" support impairment (AL, FISH, REC, SHELLFISH) affected by the pollutant or impairment listed in item c.</u>
- f. If yes for d, will use of the BMPs proposed for your project ensure the stormwater discharges leaving the site will NOT contribute to or cause further water quality standard violations for the impairment(s) listed in c? NOTE: If your answer to item f is NO, this site is NOT eligible for coverage under the CGP. You may contact the Department to determine if an individual permit application is necessary or you may revise your project to include appropriate Best Management Practices, controls, and procedures to bring your discharge into compliance

2. TMDL Impaired Waterbodies

- a. List the **nearest SCDHEC water quality monitoring station(s)** to which the site's construction stormwater discharges will drain. List WQMS identified in part V.D.1.a of this table.
- b. Identify whether a TMDL is listed for this WQMS. NOTE: See the following website for a list of all WQMS with Approved S.C. Total Maximum Daily Loads (TMDLs): http://www.scdhec.gov/environment/water/tmdl/. Select "Approved SC TMDLS", then select "Sites Covered Under an Approved TMDL and Corresponding WQ Attainment Status". Select "Edit" from the top toolbar. Then, select "Find". Enter the WQMS exactly as listed and hit enter.
 - If a WQMS is NOT found, then select "No," Stop and proceed to Section VI. If a WQMS is found, then select "Yes" and proceed to item c.
- **c. If yes for b**, identify and list the impairment(s) or pollutants listed as **CAUSE(S)** of the impairment (see 7th column labeled "CAUSE") and proceed to item **d**. If the WQMS(s) is impaired for more than one parameter, then the WQMS will be listed multiple times on successive rows.
- d. If yes for b, identify whether the standard has been ATTAINED for the impairment(s). NOTE: See the 8th column labeled "USE SUPPORT" to determine if the standard has been attained for each impairment for each WQMS. "FULLY SUPPORTED" means the <u>standard has been attained</u> for the impairment listed in the "CAUSE" column. "NOT SUPPORTED" means that the <u>standard has NOT been attained</u> for that impairment. If no for d (the standard has NOT been attained (NOT SUPPORTED) for all impairments for all WQMS(s)), proceed to item e. If yes for d (the standard has been attained for all impairments for all WQMS(s)), proceed to Section VI.
- e. Identify whether the site's stormwater discharges contain any pollutants causing the impairment(s). If no for e, proceed to Section VI. If yes for e, proceed to f.
- f. If yes for e, are your discharges consistent with the assumptions and requirements of the TMDL(s)? NOTE: If your answer to item f is NO, this site is NOT eligible for coverage under the CGP. You may contact the Department to confirm that adherence to a C-SWPPP that meets the requirements of the CGP will be consistent with the TMDL. Where a TMDL has not specified a WLA applicable to construction stormwater discharges, but has not specifically excluded these discharges, adherence to a C-SWPPP that meets the requirements of the CGP will generally be assumed to be consistent with the approved TMDL. If the TMDL specifically precludes such discharges, the site is not eligible for coverage under the CGP.
- VI. <u>Signatures and Certifications</u> DO NOT SIGN IN BLACK INK! The NOI must have original signatures unless the application being submitted to DHEC is one approved by an MS4.

C-SWPPP Preparer - The same registered professional must sign and seal the NOI form, C-SWPPP, calculations, and supporting documentation.

Primary Permittee - If the Primary Permittee or Project Owner/ Operator is a company, print the name of the person who is signing the NOI for the Owner/ Operator. A person with signatory authority for the Owner/ Operator must sign the application. The C-SWPPP Preparer cannot sign the application for the Owner/ Operator. The C-SWPPP, all reports, including monthly reports, and any information requested by DHEC must be prepared under the direction or supervision of a person with signatory authority for the Owner/ Operator or a duly authorized representative.

See below for a summary and §122.22 of S.C. Reg. 61-9 (Appendix C of the CGP) for complete information about signatory authority requirements.

- Corporation: A responsible corporate officer (e.g., president, vice-president, certain managers)
- Partnership or Sole Proprietorship: A general partner or the proprietor, respectively
- Municipality, State, Federal or Other Public Agency: Principal executive officer or ranking elected official.