Post & Courier

CHARLESTON COUNTY COUNCIL PUBLIC HEARING: PLANNED DEVELOPMENT AMENDMENT Tuesday, August 20, 2019, 6:30 PM

Charleston County Council will hold a public hearing 6:30 pm, August 20, 2019, in County Council Chambers (second floor of Lonnie Hamilton, III, Public Services Building, 4045 Bridge View Drive, N. Charleston, SC 29405) on the following:

<u>ZREZ-05-19-00099</u>: Request to amend PD-128A, Maybank Highway Planned Development, to PD-128B, Maybank Highway Planned Development, to allow Limited Home Rental Short-Term Rentals on a total of 3.21 acres at TMS 279-00-00-323, -315 and -320 (1740, 1724, and 1725 Dominic Drive).

For more details, visit www.charlestoncounty.org or contact the Charleston County Planning Department at (843) 202-7200. This Public Notice is in accordance with Section 6-29-760 of the Code of Laws of South Carolina.

Kristen L. Salisbury Clerk of Council

Planned Development Amendment Request: ZREZ-05-19-00099, PD-128B Maybank Highway Case History

Public Hearing: August 20, 2019
Planning/Public Works Committee: September 5, 2019
First Reading: September 10, 2019
Second Reading: September 24, 2019
Third Reading: October 8, 2019

CASE INFORMATION

Location: 1724, 1725 & 1740 Dominic Drive (Johns Island Area)

Parcel Identification: 279-00-00-315, -320, -323

Council District: 8

<u>Property Size</u>: TMS 279-00-00-315 is 1.84 acres, -320 is 0.52 acres, and -323 is 0.85 acres for a total of 3.21 acres.

<u>Application:</u> Request to rezone from the Planned Development, PD-128A, Maybank Highway, Zoning District to the Planned Development, PD-128B, Maybank Highway, Zoning District to allow for Limited Home Rental Short-Term Rentals.

Zoning History:

PD-128 was approved in December 2006 for three single-family dwellings. PD-128 was rezoned to PD-128A in February 2009 to allow for an accessory dwelling unit on each of the three lots and to convert an existing garage on TMS 279-00-00-323 to become an accessory dwelling unit.

To date, two single-family dwellings have been built and the existing garage has been converted to an accessory dwelling unit. Specifically, TMS 279-00-00-315 has one single family dwelling; TMS 279-00-00-323 contains one single-family dwelling and one accessory dwelling unit (the converted garage), and TMS 279-00-00-320 is undeveloped.

Adjacent Zoning:

There is a mixture of zoning districts surrounding the property. Adjacent properties are zoned either Agricultural Preservation (AG-8) or Agricultural Residential (AGR), and Agricultural Preservation (AG-15) zoning exists on properties located across the creek on Wadmalaw Island. Uses surrounding the property include single-family dwellings and agricultural uses.

Overview of Requested PD Guidelines

The applicant is requesting to rezone from the Planned Development, PD-128A, Maybank Highway, Zoning District to the Planned Development, PD-128B, Maybank Highway, Zoning District to allow for Limited Home Rental Short-Term Rentals.

Specifically, PD-128B requests the following:

- Single-family dwellings and accessory dwelling units on all parcels may be used for Limited Home Rental Short-Term Rentals in accordance with Article 6.8 of the ZLDR.
- Parking for the Limited Home Rental Short-Term Rentals will be provided in accordance with Section 9.3.2 of the ZLDR.
- Replace language throughout the PD specifying that issues not addressed in the PD must comply with the ZLDR in effect in 2006/2008 with compliance with the AGR Zoning District regulations in effect at the time of subsequent development application submittal; and

Remove Appendix A, which included Article 4.7; Chapter 5, Articles 5.1 through 5.8 and Chapter 5
Maps; and Chapter 6, Articles 6.1 through Article 6.6, including Article 6.1 Use Table; of the July 18,
2006 ZLDR.

<u>Municipalities Notified/Response</u>: The City of Charleston, City of North Charleston, Town of Kiawah Island, Town of Seabrook Island, and Town of James Island were notified of this request but have not responded.

Public Input: No public input has been received at this stage.

STAFF RECOMMENDATION

According to Section §4.23.9 E (9) of the *Zoning and Land Development Regulations Ordinance (ZLDR)*, applications for PD Development Plans may be approved only if County Council determines that the following criteria are met:

- A. The PD Development Plan complies with the standards contained in this Article; Staff response: The proposed amendment to the Planned Development complies with the standards contained in ZLDR Article 4.23.
- B. The development is consistent with the intent of the *Comprehensive Plan* and other adopted policy documents; and
 Staff response: Prior to the adoption of PD-128, the parcels were zoned AGR. This PD application amendment request is consistent with the Short-Term Rental requirements of the AGR Zoning District,

amendment request is consistent with the Short-Term Rental requirements of the AGR Zoning District, allowing for up to 72 rental days and requiring that the property be owner-occupied (Limited Home Rental). The request is consistent with the Short-Term Rental regulations for the AGR Zoning District.

C. The County and other agencies will be able to provide necessary public services, facilities, and programs to serve the development proposed, at the time the property is developed. Staff response: The proposed amendment to PD-128A to allow for Limited Home Rental Short-Term Rentals is consistent with the existing development. Previous letters of coordination provided for the Planned Development remain satisfactory and do not need to be updated to account for the proposed use.

The requested PD amendment is consistent with the Comprehensive Plan and the Charleston County Zoning and Land Development Regulations Ordinance (ZLDR) and therefore Staff recommends approval with the following conditions:

- Sec. II, Land Use, 2nd paragraph: Change language proposed in the fifth sentence to state "Permitted single-family detached residential Dwellings and accessory dwellings may be used for Limited Home Rental Short-Term Rentals in accordance with the requirements of ZLDR Article 6.8, Short-Term Rentals as they apply to the AGR Zoning District that are in effect at the time of subsequent development application submittal."
- Sec. IV, Accessory Dwellings, 1st bullet: Delete "(July 18, 2006)".

PLANNING COMMISSION MEETING: JULY 8, 2019

Recommendation: Approval with conditions (Vote: 6-0, with 3 absent).

Conditions of Approval:

- Sec. II, Land Use, 2nd paragraph: Change language proposed in the fifth sentence to state "Permitted single-family detached residential Dwellings and accessory dwellings may be used for Limited Home Rental Short-Term Rentals in accordance with the requirements of ZLDR Article 6.8, Short-Term Rentals as they apply to the AGR Zoning District that are in effect at the time of subsequent development application submittal."
- Sec. IV, Accessory Dwellings, 1st bullet: Delete "(July 18, 2006)".

Speakers: No one spoke in support or in opposition of the application.

Notifications:

189 notification letters were sent to owners of property located within 300 feet of the boundaries of the subject parcel and individuals on the Johns Island Interested Parties List on June 21, 2019. Additionally, this request was noticed in the *Post & Courier* on June 21, 2019.

PUBLIC HEARING: AUGUST 20, 2019

Notifications:

189 notification letters were sent to owners of property located within 300 feet of the boundaries of the subject parcel and individuals on the Johns Island Interested Parties List on August 2, 2019. Additionally, this request was noticed in the *Post & Courier* on August 2, 2019.



Public Hearing – August 20, 2019
Planning/Public Works Committee – September 5, 2019

ZREZ-05-19-00099

Johns Island Area: 1724, 1725 and 1740 Dominic Drive

• Parcel I.D.: 279-00-00-315, -320, -323

 Request to rezone from the Planned Development, PD-128A, Maybank Highway, Zoning District to the Planned Development, PD-128B, Maybank Highway, Zoning District to allow for Limited Home Rental Short-Term Rentals.

Applicants: Clara Lobo and Jacqueline Baer

P.O. Box 306, Johns Island, SC 29457

Owners: Clara Lobo (1724 Dominic Drive)

Jacqueline Baer (1724 & 1725 Dominic Drive)
Cherie and William Roff (1740 Dominic Drive)

Representative: Eric Baer

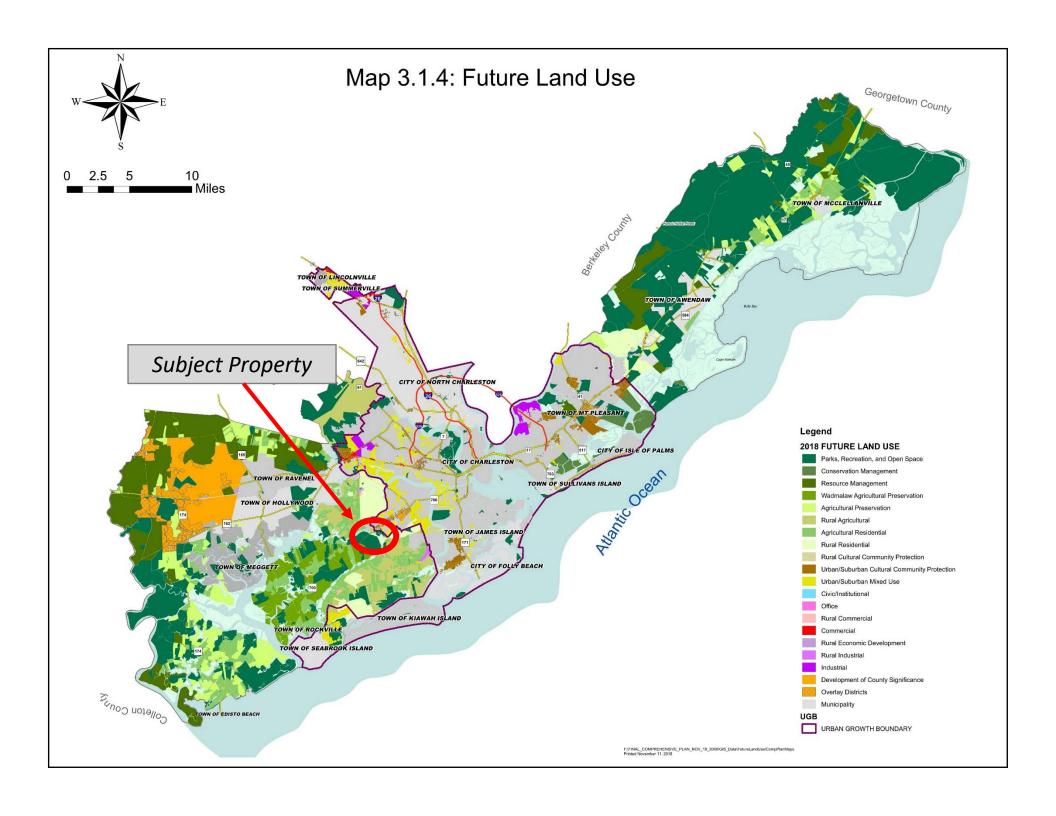
P.O. Box 306, Johns Island, SC 29457

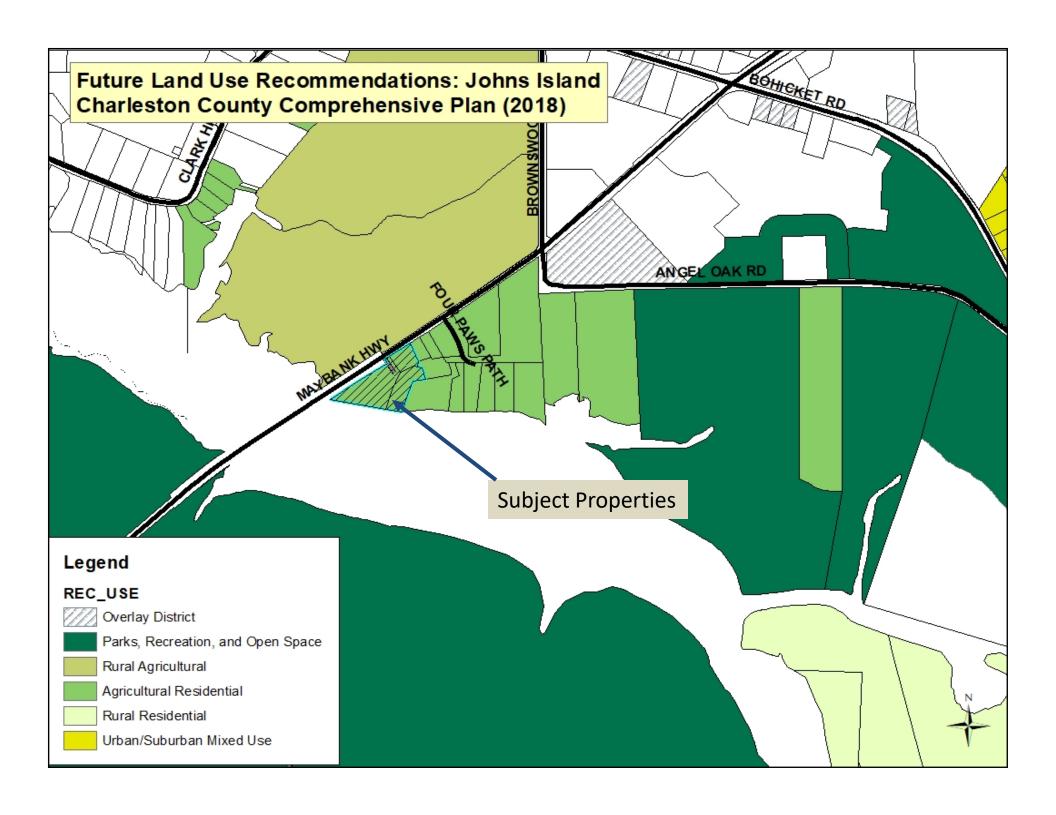
• Acreage: 3.21 acres

Council District: 8

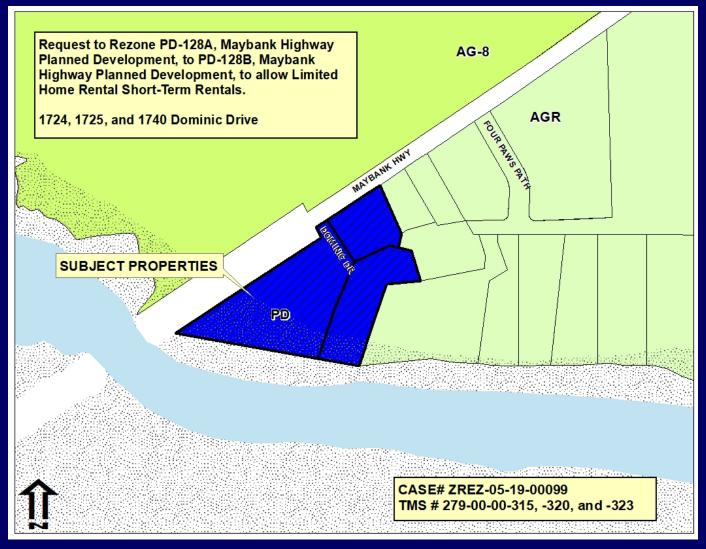
Zoning History

- PD-128 was approved in December 2006 for three single-family dwellings. PD-128 was rezoned to PD-128A in February 2009 to allow for an accessory dwelling unit on each of the three lots and to convert an existing garage on TMS 279-00-00-323 to become an accessory dwelling unit.
- To date, two single-family dwellings have been built and the existing garage has been converted to an accessory dwelling unit. Specifically, TMS 279-00-00-315 has one single family dwelling; TMS 279-00-00-323 contains one single-family dwelling and one accessory dwelling unit (the converted garage), and TMS 279-00-00-320 is undeveloped.



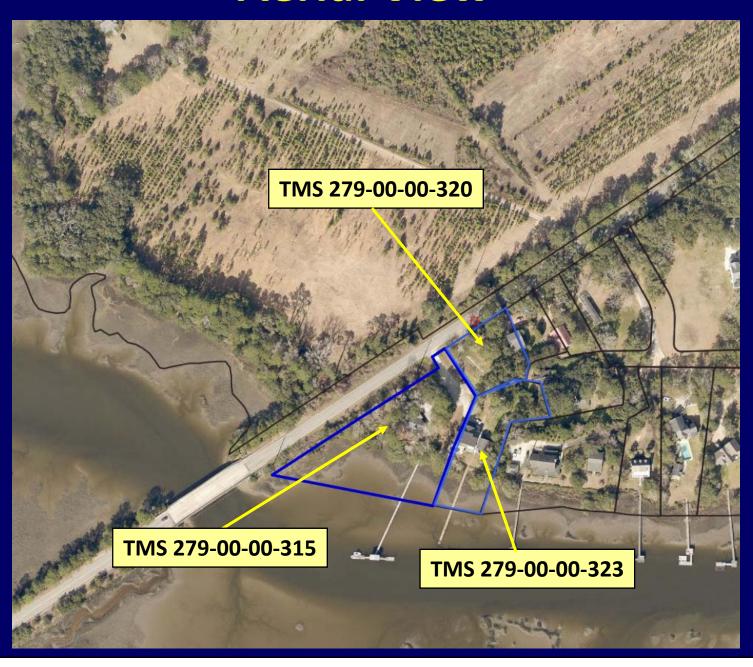


Area Description

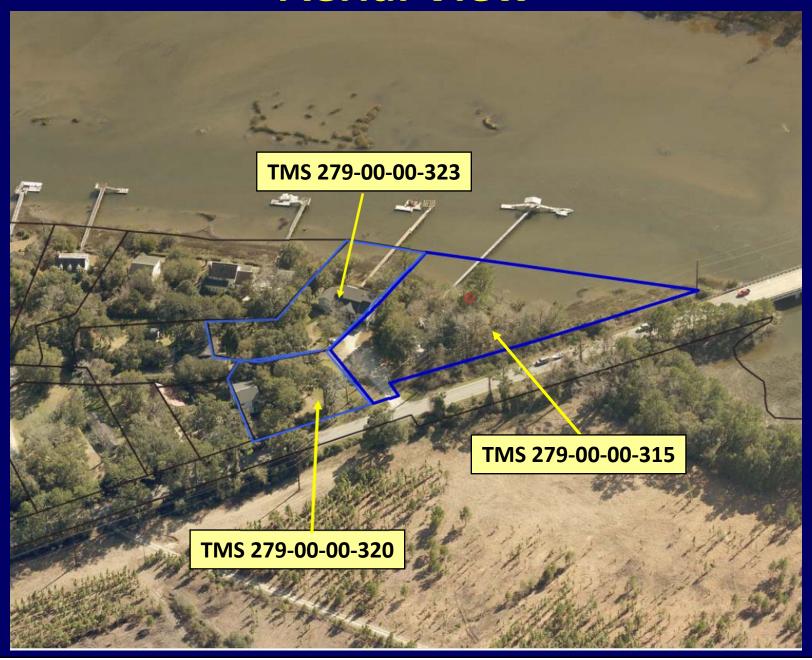


There is a mixture of zoning districts surrounding the property. Adjacent properties are zoned either Agricultural Preservation (AG-8) or Agricultural Residential (AGR), and Agricultural Preservation (AG-15) zoning exists on properties located across the creek on Wadmalaw Island. Uses surrounding the property include single-family dwellings and agricultural uses.

Aerial View



Aerial View



ZREZ-05-19-00099



1 – Subject Property 1724 Dominic

2 – Subject Property 1725 Dominic



ZREZ-05-19-00099

3 – Subject Property 1740 Dominic





4 – Adjacent Property



5 – Adjacent property

PD-128A Requested Amendments

The applicant is requesting to rezone from the Planned Development, PD-128A, Maybank Highway, Zoning District to the Planned Development, PD-128B, Maybank Highway, Zoning District to allow for Limited Home Rental Short-Term Rentals.

Specifically, PD-128B requests the following:

- Single-family dwellings and accessory dwelling units on all parcels may be used for Limited Home Rental Short-Term Rentals in accordance with Article 6.8 of the ZLDR.
- Parking for the Limited Home Rental Short-Term Rentals will be provided in accordance with Section 9.3.2 of the ZLDR.
- Replace language throughout the PD specifying that issues not addressed in the PD must comply with the ZLDR in effect in 2006/2008 with compliance with the AGR Zoning District regulations in effect at the time of subsequent development application submittal; and
- Remove Appendix A, which included Article 4.7; Chapter 5, Articles 5.1 through 5.8 and Chapter 5 Maps; and Chapter 6, Articles 6.1 through Article 6.6, including Article 6.1 Use Table; of the July 18, 2006 ZLDR.

Approval Criteria

According to Section §4.23.9 E (9) of the *Zoning and Land Development Regulations*Ordinance (ZLDR), applications for PD Development Plans may be approved only if County

Council determines that the following criteria are met:

- A. The PD Development Plan complies with the standards contained in this Article; Staff response: The proposed amendment to the Planned Development complies with the standards contained in ZLDR Article 4.23.
- B. The development is consistent with the intent of the *Comprehensive Plan* and other adopted policy documents; and

Staff response: Prior to the adoption of PD-128, the parcels were zoned AGR. This PD application amendment request is consistent with the Short-Term Rental requirements of the AGR Zoning District, allowing for up to 72 rental days and requiring that the property be owner-occupied (Limited Home Rental). The request is consistent with the Short-Term Rental regulations for the AGR Zoning District.

C. The County and other agencies will be able to provide necessary public services, facilities, and programs to serve the development proposed, at the time the property is developed.

Staff response: The proposed amendment to PD-128A to allow for Limited Home Rental Short-Term Rentals is consistent with the existing development. Previous letters of coordination provided for the Planned Development remain satisfactory and do not need to be updated to account for the proposed use.

Recommendation

The request is consistent with the Comprehensive Plan and the Charleston County Zoning and Land Development Regulations Ordinance (ZLDR)

STAFF & PLANNING COMMISSION RECOMMENDATIONS:

Approval with Conditions

Recommended Conditions of Approval

- Sec. II, Land Use, 2nd paragraph: Change language proposed in the fifth sentence to state "Permitted single-family detached residential Dwellings and accessory dwellings may be used for Limited Home Rental Short-Term Rentals in accordance with the requirements of ZLDR Article 6.8, Short-Term Rentals as they apply to the AGR Zoning District that are in effect at the time of subsequent development application submittal."
- Sec. IV, Accessory Dwellings, 1st bullet: Delete "(July 18, 2006)".

Notifications

• June 21, 2019

- 189 notifications were sent to owners of property located within 300 feet of the boundaries of the subject parcel and individuals on the Johns Island Interested Parties List.
- Ad ran in the Post & Courier.

August 2, 2019

- 189 notifications were sent to owners of property located within 300 feet of the boundaries of the subject parcel and individuals on the Johns Island Interested Parties List.
- Ad ran in the Post & Courier.



Public Hearing - August 20, 2019
Planning/Public Works Committee - September 5, 2019

ZONING CHANGE APPLICATION

CASE ZREZ-05-19-00099 PD 128B

PROPERTY INFORMATION

PROPERTY INFORMATION	4045 Bridge View Drive North Charleston, SC 29405
CURRENT DISTRICT 128 A REQUESTED DISTRICT 128 B	CLIA DI ECTONI (GAN 202 ENA)
PARCEL ID(S) 2790000315 , 2790000323 , 279000	### COUNTY Fax: (843) 202-7222
CITY/AREA OF COUNTY Johns Island	
STREET ADDRESS 1724, 1740 DOMINI	i Drive ACRES 3,21
DEED RECORDED: BOOK PAGE DATE	
PLAT RECORDED: BOOK BEK PAGE 902 DATE	7/27/200 Approval # 20894
APPLICANT—OWNER—REPRESENTATIVE	
APPLICANT Clara Lobo and Jacqueline B	««Home phone <u>843-\$60-8380</u>
MAIL ADDRESS PO Box 306	WORK PHONE 843 - 559 - 1938
CITY, STATE, ZIP Johns Island, SC 2945	CELL PHONE
clara plobo a gnail, com	EMAIL
OWNER (IF OTHER THAN APPLICANT)	HOME PHONE
MAIL ADDRESS	WORK PHONE
CITY, STATE, ZIP	CELL PHONE
	EMAIL
REPRESENTATIVE Eric Baer	HOME PHONE 843-303-1976
MAIL ADDRESS PO BOX 306	WORK PHONE
CITY, STATE, ZIP Johns Island, SC	CELL PHONE
29457	EMAIL baerassociates a gnail.
CERTIFICATION	
	ed Plat showing present boundaries of property
This application will be returned to the applicant within fifteen (15) business days if Copy of Current Recorded Deed to the property (Owner's signature must match documentation.)	
these items are not submitted with the application or if any are found to be ✓ Copy of Signed Restricted Covenants Affidavit	
inaccurate: Copy of Signed Posted Notice Affidavit √ Fee \$150.00 plus \$10.00 per acre (Fees vary for Planned Developments.)	
The Direction	
I (we) certify that	
Provided and all information is correct. AB AMC Claya P Lohos 17/19 578 57119	
Signature of Owner(s)	licanti Panzasantativa (it other than owner)

OFFICE USE ONLY

Amount Received 300.42

Cash? □

Check? 4 2058

Zoning Inspector's Signature

Invoice Number

Date

Zoning/Planning

Department Lonnie Hamilton, III **Public Services Building**

Final Version W/ Conditions

128 A



Maybank Highway Planned Development (PD) Development Guidelines and Land Use Plan

Charleston County Property TMS# 279-00-00-315, 320, 322, and 323



I. Purpose and Intent of Project

There were 4 separate parcels ranging from 0.29 high acres to 0.73 high acres. They were recently combined to form 3 separate parcels ranging from 0.524 high acres to 0.638 high acres.

We are requesting a revision to the previously approved PD to allow for accessory dwelling units.

Any details not addressed in the planned development shall meet the requirements of the Charleston County Zoning and Land Development Regulations/or the AGR Zoning District. See attached AGR Standards which shall apply indefinitely. (Attach Chapters 4, 6, and summary section) shall meet the requirements of the AGR Zoning District in effect at the time of subsequent development application submittal.

II. Land Use

The subject property is comprised of three parcels TMS # 279-00-00-315, 279-00- 00-320, and 279-00-00-323 consisting of approximately 3.20 acres, of which approximately 1.72 acres is highland. Parcel 279-00-00-315 currently has an existing home, and parcel 279-00-00-323 has an existing 800 square foot two car garage Parcel 279-00-00-320 has an existing mobile home which shall be removed. The properties are currently zoned PD- 128A;

TMS # 279-00-00-315 is .638 high acres, TMS # C-2A: 279-00-00-320 shall consist of .524 high acres, and TMS # 279-00-00-323 shall consist of 0.554 high acres. The max number of units for these combined parcels is three, with a maximum density of 0.57 units per acre. Two of the properties, TMS # 279-00-00-315 and 279-00-00-323 have water frontage. The land use of the proposed development is for single-family detached residential dwellings and accessory dwellings less than 1500 square feet on each of the three new lots. Permitted single-family detached residential dwellings and accessory dwellings may be used for Limited Home Rental Short-Term Rentals in accordance with Article 6.8, Short-Term Rentals, of the ZLDR in effect at the time of subsequent development application submittal. The existing 800 square foot garage located on Lot 279- 00-00-323 shall be upgraded to an accessory dwelling as long as it meets all building code requirements. In addition, the existing accessory dwelling on lot 279-00-00-323 may be occupied prior to the construction of a principle dwelling unit. Please note this structure is inside the proposed OCRM Critical Line Setback, if this accessory dwelling is destroyed the structure may be rebuilt as its said kind in its existing location. In addition, a portion of the existing residence located on 279-00-00-315 is located within the proposed setback. Should this residence be destroyed it too may be rebuilt as said kind in its existing location. Permits must be in hand within one year of the destruction per the current ordinance in March 2008. Accessory dwelling unit requirements and any other regulations not covered in the PD document shall comply with the requirements of the AGR Zoning District in effect at the time of subsequent development submittal should reference the AGR zoning district standards of ZLDR as amended on March 4, 2008. All lots must comply with the requirements of all area service providers.

III. Setback Criteria

Proposed Density/Intensity and Dimensional Standards

Max. Number of Lots = 3 Lots
Min. Lot Size = 0.50 High Acres
Max. Density = .57 units/acre
Min. Lot Width = 90'
Max Building Cover =30%
Max Building Height =35 feet above base flood Min
Length to Width Ratio =4:1

Min Setbacks

Front Maybank Hwy =25 feet Front =10 feet Side from Easement =10 feet Rear =10 feet

Waterfront Development Standards

The waterfront development standards for the proposed development are:

Min. Lot Area: 0.5 High Aces Min. Lot Width: 90 feet

Min. Lot Width Average: 170 feet Min. Buffer from OCRM Critical Line: 35 feet Min. Building Setback for Lot 279-00-0000 315 from OCRM Critical Line: 50 feet Min. Building Setback for Lot 279-00-00-323 from OCRM Critical Line: 50

feet

IV. Accessory Dwellings

- The lots shall not be required to be a minimum of 50 percent larger than the minimum area required for a principal residential structure as required by Charleston County Zoning and Land Development Regulations (July 18, 2006).
- Only one accessory dwelling unit shall be permitted per zoning lot
- The heated gross floor area of the accessory dwelling unit shall not exceed 1,500 square feet.
- Separate electric meters shall not be allowed for attached accessory dwellings but shall be allowed for detached units.
- Each of the three stated lots shall be eligible for accessory dwelling units that meet the above requirements.
- All accessory dwelling units will meet all lot standards unless otherwise noted.

V. Screening and Buffering

A 15-foot landscape buffer will be provided along the Maybank Highway. The Buffer will be planted with a minimum of two canopy trees, 3 evergreens under story trees, and 30 shrubs per 100 feet of road frontage. Buffers will be in place prior to the issuance of the CO of the first new primary dwelling unit. See conceptual drawing #3 attached.

The proposed development shall meet the requirements of Article 9.4, Tree Protection and Preservation.

VI. Roadways

All roadways shall be designed to meet the internal fire code as adopted by Charleston County Council.

VII. Street Lighting

Street Lighting will be provided to meet Charleston County Standards.

VIII. Signage

Street signs and other signage required by Charleston County shall be provided and shall meet Charleston County and SCDOT Standards.

IX. Fencing

Fencing shall meet Charleston County Ordinance and Building Codes.

X. Utilities

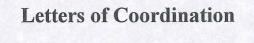
- All new and/or relocated utilities shall be place underground
- Water at the site shall be provided by St. Johns Water Company and a letter of availability contingent upon the new 24" line is provided.
- Sewer at the site shall be provided by septic tank and as approved by SC DHEC.
- Electricity at the site shall be provided by Berkley Electric Coop.
- Fire Protection shall be provided by St. John's Fire District. A Fire/Emergency Services Confirmation is provided.
- A letter of Coordination from SCDOT is also provided.

XI. Schedule

All landscaping improvements shown in the attached plans shall be completed prior to the CO of the first primary dwelling unit being issued.

XII. Parking

Parking for the Limited Home Rental Short-Term Rentals shall comply with Section 9.3.2, Off-Street Parking Schedule, of the ZLDR in effect at the time of subsequent development application submittal.





C. Earl Hunter, Commissioner Promoting and protecting the health of the public and the environment.

Brandon White Charleston County

Re: File# 2001030081, TMS# 279-00-00-320 and File# 1997040032, TMS# 279-00-00-315.

There are existing septic systems on each of the above referenced lots that are allowed to be used for residential purposes. The original permit requirements still apply, and no additional upgrades or increases are allowed without prior written approval from this office. If the system malfunctions at any time, repair/upgrade will be required. If repair cannot be made water flow must be reduced to allow the system to function properly or connection to public sewer will be required.

Respectfully,

Brandon Stephens

Charleston County Environmental Health

SC DHEC

Post Office Box 629 John's Island, South Carolina 29457-0629 (843) 559-0186

June 20, 2006

Mr. Bryan Kizer B.P. Barber & Associates 4016 Salt Pointe Parkway Charleston, SC 29405

Re:

TMS # 279-00-00-323

Water Availability and Willingness to Serve

Dear Mr. Kizer:

This letter is to confirm that TMS number 279-00-00-323, owned by Laura McKenzie and Alan Wilson, on Johns Island is within the water service area of the St. John's Water Company, Inc. (SJWC). SJWC does have water available from an existing 2½-inch water line located on Maybank Highway for a single ¼-inch water service to TMS number 279-00-00-323. Our system is SC DHEC approved and we have the capacity and willingness to provide a single potable water service to TMS number 279-00-00-323.

If you have any questions, please feel free to give me a call.

Sincerely,

Alla Robinshaus

Ava Robichaux General Manager

· •

Post Office Box 629 John's Island, South Carolina 29457-0629 (843) 559-0186

June 20, 2006

Mr. Bryan Kizer B.P. Barber & Associates 4016 Salt Pointe Parkway Charleston, SC 29405

Re:

TMS # 279-00-00-322

Water Availability and Willingness to Serve

A. Suckaus

Dear Mr. Kizer:

This letter is to confirm that TMS number 279-00-00-322, owned by Laura McKenzie and Alan Wilson, on Johns Island is within the water service area of the St. John's Water Company, Inc. (SJWC). SJWC does have water available from an existing 2½-inch water line located on Maybank Highway for a single ¾-inch water service to TMS number 279-00-00-322. Our system is SC DHEC approved and we have the capacity and willingness to provide a single potable water service to TMS number 279-00-00-322.

If you have any questions, please feel free to give me a call.

Sincerely,

Ava Robichaux General Manager

Post Office Box 629 John's Island, South Carolina 29457-0629 (843) 559-0186

June 20, 2006

Mr. Bryan Kizer B.P. Barber & Associates 4016 Salt Pointe Parkway Charleston, SC 29405

Re:

TMS # 279-00-00-320

Water Availability and Willingness to Serve

Dear Mr. Kizer:

This letter is to confirm that TMS number 279-00-00-320, owned by Laura McKenzie, on Johns Island is within the water service area of the St. John's Water Company, Inc. (SJWC). SJWC does have water available from an existing 2½-inch water line located on Maybank Highway for a single ¾-inch water service to TMS number 279-00-00-320. Our system is SC DHEC approved and we have the capacity and willingness to provide a single potable water service to TMS number 279-00-00-320.

If you have any questions, please feel free to give me a call.

Sincerely, Aug Loluchaus

Ava Robichaux

General Manager

Post Office Box 629 John's Island, South Carolina 29457-0629 (843) 559-0186

June 20, 2006

Mr. Bryan Kizer B.P. Barber & Associates 4016 Salt Pointe Parkway Charleston, SC 29405

Re:

TMS # 279-00-00-315

Ava Loluchaux

Water Availability and Willingness to Serve

Dear Mr. Kizer:

This letter is to confirm that TMS number 279-00-00-315, owned by Laura McKenzie and Alan Wilson, on Johns Island is within the water service area of the St. John's Water Company, Inc. (SJWC). SJWC does have water available from an existing 2½-inch water line located on Maybank Highway for a single ¾-inch water service to TMS number 279-00-00-315. Our system is SC DHEC approved and we have the capacity and willingness to provide a single potable water service to TMS number 279-00-00-315.

If you have any questions, please feel free to give me a call.

Sincerely,

Ava Robichaux

General Manager

Cortes Untry

ST. JOHN'S FIRE DISTRICT

COMMISSIONERS:

THOMAS KULICK, Chairman JOHN HART, Vice-Chairman ERIC P. BRITTON SAMUEL BROWNLEE WANDA FORD SUSANNE HOLLOMAN GENEVA SMITH P.O. BOX 56 JOHNS ISLAND, S.C. 29457 PHONE: (843) 559-9194 FAX: (843) 559-3687



KARL E. RISTOW. Fire Chief

19 June 2005

Mr. Bryan Kizer, P.E. Senior Project Manager B.P Barber & Associates, Inc. 4016 Salt Pointe Parkway North Charleston, SC 29405

Re: Fire/Emergency Services Confirmation

Dear Sir:

Please accept this letter as confirmation that the St. Johns Fire District furnishes fire and emergency services contingent to the properties on Johns Island, South Carolina: TMS # 279-00-00-315, 279-00-00-320, 279-00-00-322, and 279-00-00-323. Further, pursuant to the infrastructure of this planned development, the St. Johns Fire District shall enforce the requirements outlined in the National Fire Protection Association's (NFPA) 1141, Standard for Fire Protection in Planned Building Groups, 2003 Edition, which have been satisfied, for the most part, by your letter outlining the scope of work to be performed.

Additionally, adequate fire flow (available water supply for structural firefighting) shall be required and made available from a public water source and a fire hydrant (s) as directed by the St. Johns Water District.

Should you require any additional assistance or further explanation concerning the aforementioned requirements; please contact the St. Johns Fire Prevention Division.

Sincerely,

D.S. Chase

Chief Fire Inspector

OARD: lizerh M. Hagood hairman dwin H. Cooper, III ic Chairman

teven G. Kisner

ary

DHE C

BOARD: Henry C. Scott

Paul C. Aughtry, III

Glenn A. McCall

Coleman F. Buckhouse, MD

C. Earl Hunter, Commissioner

Promoting and protecting the health of the public and the environment

June 13, 2007

ALAN WILSON
1830 SAVANNAH HWY
CHARLESTON SC 29407

RE: MAYBANK HIGHWAY SUBDIVISION, Charleston County

File number: 10-07-03-16

Dear Alan Wilson:

The Department of Health and Environmental Control (Department or DHEC) has approved the Stormwater Pollution Prevention Plan (SWPPP) for the referenced project on June 13, 2007 BY DEFAULT WITHOUT REVIEW. Based on your submission of the Notice of Intent (NOI) and in accordance with the NPDES General Permit for Storm Water Discharges from Large and Small Construction Activities SCR100000 (2006 CGP), this project has been granted coverage under the 2006 CGP. This project's general permit coverage number is SCR10F779. The total disturbed area for this site is .5 acres. This NPDES coverage expires on 06/13/2012, 5 years from the date of issuance.

See attached DHEC Office of Ocean and Coastal Resource Management (DHEC-OCRM) certification approved May 9, 2007 for additional conditions related to the Coastal Zone Consistency determination.

An as-built survey, signed and sealed by a S.C. Licensed Land Surveyor, should be submitted to DHEC-OCRM for the detention pond(s) on this site. The survey(s) should show grades, contours, and depths for all ponds and should include the elevations and dimensions of all outlet structures, including but not limited to pipes, orifices, risers, weirs, and emergency spillways. A statement signed by the project's S.C. Registered Engineer indicating that the pond(s) was installed and is operating as shown on approved plans and in approved calculations is required. If the elevations or dimensions of the structures listed above do not match those used in the approved plans, provide a certification statement signed by the project's S.C. Registered Engineer indicating that the pond, as built, will function as shown in approved calculations. A new analysis of the pond (routing) may be necessary. The as-built survey and/ or analysis must be accepted by the Department before a Notice of Termination (NOT) can be submitted.

The 2006 CGP can be downloaded at the following website:

http://www.scdhec.gov/eqc/water/pubs/finalcgp.pdf or you may request a copy from us
via email (stormwatercgp@dhec.sc.gov). You are responsible for ensuring your
contractor(s) complies with the approved SWPPP and the minimum requirements of
the 2006 CGP. Also, you are responsible for overall compliance with the Storm
Water Management and Sediment Reduction Act of 1991 (1991 Act) and the Federal
Clean Water Act (CWA).

You must notify this DHEC-OCRM Office prior to starting any land-disturbing activity. The address and telephone number of the DHEC-OCRM office are as follows:

S.C. DHEC-OCRM 1362 MCMILLAN AVE STE 400

CHARLESTON SC 29405 843-953-0200

You should be aware that this approval is only applicable for the SWPPP that was submitted for this project. Any additional construction or land disturbing activity beyond the scope of the approved plans is not authorized. Any future work for this project not shown on the stamped, approved plans will require that you submit another site plan for review and approval. All major modifications require review and approval by the Department. Minor modifications to the approved SWPPP may be made by the SWPPP preparer and do not require review and approval by the Department; these changes should be signed and dated by the SWPPP preparer. Please see our website for a list of major and minor modifications; if you have a question about whether a modification is major or minor, contact the DHEC-OCRM at (843) 953-0200.

Please contact Richard V Geer at 843-953-0238 to arrange for pick up or mailing of three (3) sets of stamped, approved plans. A copy of the stamped, approved SWPPP (including a copy the 2006 CGP and signed co-permittee and contractor certifications), NOI, and CGP coverage letter from DHEC must be retained at the construction site (or accessible within 30 minutes during normal business hours) from the date of commencement of construction activities to the date of final stabilization. A copy of the stamped, approved SWPPP must be available at a central location on-site for the use of all those identified as having responsibilities under the SWPPP whenever they are on the construction site. If an on-site location is unavailable to store the SWPPP when no personnel are present, notice of the plan's location must be posted near the main entrance at the construction site.

All contractors who will conduct land-disturbing activities at the site must sign a certification statement as a co-permittee or as a contractor who is not a co-permittee. This document is available on our website: http://www.scdhec.gov/stormwater. You are responsible for any contractor who is not a permittee. You are also responsible for listing all contractors in the SWPPP and for holding a pre-construction conference with each co-permittee and contractor who is not a co-permittee before they can conduct land-disturbing activity at the site.

The Department may conduct periodic inspections of your site. Any violations found during these inspections may result in enforcement action. Failure to comply with the approved SWPPP or the minimum requirements of the 2006 CGP, 1991 Act, or CWA may subject you to applicable penalties.

This NPDES coverage should be terminated by the permittee when one of the conditions listed in Section 5.1 of the 2006 CGP has been met. You <u>must</u> submit a Notice of Termination (NOT) to cancel your NPDES coverage under the 2006 CGP. Please see section 5.1 of the 2006 CGP for more information about termination of coverage. The NOT is available on our website: http://www.scdhec.gov/stormwater.

You are responsible for obtaining any other federal, state, or local permit that may be required for this project. Please note we have not sent a copy of this letter to any county or city building official. You must send a copy of this letter to these agencies, if necessary.

BOARD: Ilizabeth M. Hagood Chairman Edwin H. Cooper, III Vice Chairman Steven G. Kisner

ecretary



C. Earl Hunter, Commissioner
Promoting and protecting the health of the public and the environment

BOARD: Henry C. Scott

Paul C. Aughtry, III

Glenn A. McCall

Coleman F. Buckhouse, MD

Notice of Appeal Procedure

The following procedures are in effect beginning July 1, 2006, pursuant to 2006 Act No. 387:

- 1. This decision of the S.C. Department of Health and Environmental Control (Department) becomes the final agency decision 15 days after notice of the decision has been mailed to the applicant or respondent, unless a written request for final review is filed with the Department by the applicant, permittee, licensee, or affected person.
- 2. An applicant, permittee, licensee, or affected person who wishes to appeal this decision must file a written request for final review with the Clerk of the Board at the following address or by facsimile at 803-898-3393.

Clerk of the Board SC DHEC 2600 Bull Street Columbia, SC 29201

- 3. The request for final review should include the following:
 - a. the grounds on which the Department's decision is challenged and the specific changes sought in the decision
 - b. a statement of any significant issues or factors the Board should consider in deciding how to handle the matter
 - c. a copy of the Department's decision or action under review
- 4. In order to be timely, a request for final review must be received by the Clerk of the Board within 15 days after notice of the decision has been mailed to the applicant or respondent. If the 15th day occurs on a weekend or State holiday, the request is due to be received by the Clerk of the Board on the next working day. The request for final review must be received by the Clerk of the Board by 5:00 p.m. on the date it is due.
- 5. If a timely request for final review is filed with the Clerk of the Board, the Clerk will provide additional information regarding procedures.
- 6. The Board of Health and Environmental Control has 60 days from the date of receipt of a request for final review to conduct a final review conference. The conference may be conducted by the Board, its designee, or a committee of three members of the Board appointed by the chair.
- 7. If a final review conference is not conducted within 60 days, the Department decision becomes the final agency decision, and a party may request a contested case hearing before the Administrative Law Court within 30 days after the deadline for the final review conference.

The above information is provided as a courtesy; parties are responsible for complying with all applicable legal requirements.

October 31, 2006

Please see the enclosed "Notice of Appeal Procedure" document for information about the procedures for appealing this NPDES coverage. Also, see the enclosed document from the S.C. DHEC Compliance Assurance Division detailing some of the compliance requirements of the 2006 CGP.

If you have any questions or cannot access the referenced websites, please call Richard V Geer at 843-953-0238.

Sincerely,

Jill C. Stewart, P.E., Manager

Stormwater, Dams & Agricultural Permitting Section

CC: Bryan Kizer-B P BARBER & ASSOCIATES INC Richard V Geer-OCRM Charleston Office Region 7, Charleston EQC Office

New Compliance Requirements:

Facility inspections and monthly reports

Please note that there are several new compliance requirements under the recently issued NPDES General Permit for Storm Water Discharges from Large and Small Construction Activities, SCR100000 (2006 CGP).

- One of the following inspection schedules has been identified in your approved Storm Water Pollution Prevention Plan (SWPPP): Inspections of the site must be conducted at least once every 7 calendar days
 or at least once every 14 days and within 24 hours of the end of a storm event of 0.5 inches or greater. You must notify the Department (Bureau of Water, Compliance Assurance Division) in writing to switch your inspection schedule.
- Inspections conducted under this requirement must be available with the SWPPP and include at a minimum: a) Inspection date, b) Name, title, and qualifications of inspection personnel, c) Weather information since last inspection, including details of storm events d) Weather information and discharge information observed during the inspection, e) Location of discharges of sediment or pollutants from the site, f) Locations of Best Management Practices (BMPs) that need maintenance, g) Locations of BMPs that failed to operate as designed or were inadequate for a particular location, h) Locations where additional BMPs are needed, i) Corrective action required including changes needed in the SWPPP and implementation dates. (An inspection form that may be used for these inspections is available at http://www.scdhec.gov/stormwater or from the Compliance Assurance Division)
- For sites disturbing more than 2 acres, these inspections must be conducted by "qualified personnel" (please see section 3.10D of the 2006 CGP for details on "qualified personnel").
- For construction sites disturbing 10 acres or more, a monthly report must be submitted to SCDHEC, Bureau of Water, Compliance Assurance Division, 2600 Bull St. Columbia, SC 29201 by the 28th day of the following month and, if applicable, the appropriate Municipal Separate Storm Sewer System (MS4) operator. The monthly report must include at a minimum: a) A summary of the inspections conducted during the month, b) A listing of deficiencies and the date noted, c) For deficiencies requiring corrective action, list the name, address, and telephone number or the responsible party, d) Whether the deficiency was listed in a previous monthly report, e) Corrective actions taken and the date the actions were completed, f) Whether the SWPPP was updated to deal with the noted deficiencies, g) A copy of each inspection conducted during the month. In addition, the first monthly report must include all co-permittee agreements and contractor certifications. As co-permittees and contractors are added during the life of the project, applicable agreements and certifications must be submitted with the next monthly report. These must also be available with the SWPPP. If construction has not begun, the monthly report is still required, but it may simply state that construction has not yet started

Note: For construction sites disturbing less than ten (10) acres, DHEC may require monthly reports on either a Project-by-Project basis or Operator-by-Operator basis.



C. Earl Hunter, Commissioner Promoting and protecting the health of the public and the environment.

June 13, 2007

SCDHEC-EQC, Bureau of Water Storm Water Division 2600 Bull Street Columbia, SC 29201

RE: MAYBANK HIGHWAY SUBDIVISION CHARLESTON COUNTY EFIS # - 58176 Permit # - SCR10F779 DHEC Internal Departmental Certification

Storm Water Division:

This letter shall act as the DHEC-OCRM Coastal Zone Consistency certification for the above referenced proposed project, as per the plans dated May 9, 2007. DHEC-OCRM staff was unable to complete the review of the submitted plans for consistency with the minimum standards and criteria of South Carolina Regulation 72-300 and SCR100000 within 20 days.

- (a) Included with the engineer's copy of this certification is an initiation of construction notice to be completed and returned to the appropriate OCRM staff person. Once this initiation of construction notice is received by OCRM, a construction placard will be issued. This placard must be placed in a conspicuous place at the construction site. No work can commence until the placard is posted.
- (b) The responsible day-to-day contact must have an OCRM stamped set of plans on site at all times.
- (c) The person responsible for maintenance shall perform or cause to be performed preventive maintenance of all completed storm water management practices to ensure proper functioning. OCRM may conduct periodic maintenance inspections.
- (d) This certification is only applicable for the plans that were submitted and approved for this project.
- (e) This Coastal Zone Consistency Certification is not intended to authorize any direct or indirect impacts to any freshwater wetlands. Any unauthorized direct or indirect impacts to freshwater wetlands shall be considered a violation of this certification, and are subject to enforcement and possibly fines.
- (f) No Critical Areas as determined by OCRM shall be disturbed or altered without authorization by the Department.

(g) If unanticipated cultural materials (i.e., large, intact artifacts or animal bones; large clusters of artifacts or animal bones; large soil stains or patterns of soil stains; buried brick or stone structures; clusters of brick or stone) or human skeletal remains are discovered on the property during land altering or construction activities, then the property owner will temporarily halt those activities and immediately notify the OCRM and the State Historic Preservation Office (SHPO) of the late discoveries. A reasonable 50 to 100 foot buffer shall be immediately established around the cultural materials by the construction project manager. The buffer will be flagged by appropriate personnel. All project personnel will be notified by the property owner. No land altering activities will be allowed within this buffer zone until the course of action herein described has been established. The halt will afford the OCRM and the SHPO the opportunity to assess the situation and recommend a course of action within two (2) business days of such notification. Should a course of action not be recommended within two (2) business days then land disturbance activities may proceed.

Sincerely,

Richard V Geer Engineer Associate

Regulatory Programs Division

D	H	E	\mathbb{C}
			-
PROM			SPER

Notice of Intent (NOI) for Stormwater Discharges from
Large and Small Construction Activities,
NPDES General Permit SCR100000

ROMO		PROTECT PROSPER	(B	6)	NPDES General Permit SC	R100000	MAMA 6 305	17
For	offic	cial use only			For official use only S.C. Department of Heal	th & Environ	hrends i ("bintisht:	107
File number: 10 07 - 03 - 16			Office of Ocean & Coa APPROVED FOR C	stal Resource	Maraganeal C			
Permit number: SCR10 <u>F779</u>					Approved by:	. /3	h	CE
Submittal package complete:					Approved by:	£ /4	1000-	
Public Notice Start Date (OCRM only): 3-30-57 Public Notice Start Date (OCRM only): 3-30-57 NPDES Issued Date: 6/13/67								
Sub	mis	sion of an NOI co	nstitutes not	ice that the				
enti	ty ic	dentified in Section SCR 100000. Instruct	lintends to b	e authorized	NPDES Coverage #: _			
D . I		7 2 4 0 4 2 0 0	7	L	BY DEPAULT			
Proi	e	l/ Site Name: MA	YBANK HIG	HWAY SUBDI	IVISION Cou	nty: CHARLI	ESTON	_
Do	you	want this project	to be consid	dered for the E	IVISION Cou Expedited Permitting Program	(EPP)? ☐ Yes	No (See instruction	ns.)
	Dra	in at Information		ŝ.	· · · · · · · · · · · · · · · · · · ·			
	Pro	ject Owner/ Oper	ator (Compo	any or person):	ALLEN WILSON VILSON Comp	oany EIN:		_
	Mo	illing Address: 1830	SAVANNA	H HIGHWAY	CITY: CHARLESTON	31016. 0	U 110. Z 3 4 U	7
	Pho	one: (Day) <u>8 4 3</u> -	- <u>769-44</u>	<u>91</u> (Mob	ile)	(Fax)		
	Em	ail address (option	al):					-
II.	Pro	perty Information				IICHWAY		
	A.	Site Location (stre	et address, n	earest intersed	ction, etc.): <u>3775 MAYBANK F</u> Latitude: <u>3_2 °4_2 '5_5"</u> N	I Longitude:	-8 0 0 5 2 0 "	W
		Tay man # /list all)	· 279-00-00)-316. 320. 32	2 AND 323	- Lotigii eder		
Tax map # (list all): 279-00-00-316, 320, 322 AND 323 B. Property Owner (if different from section I above): LAURA McKENZIE ON CHARLESTON States S. C. 7ip; 2, 9, 4, 9, 2								
Mailing Address: 3775 MAYBANK HIGHWAY Phone: (Day) 8 4 3 - 8 1 9 - 3 0 0 0								
			3-8 19-	3000			w .	
111.	Site	Information	the negrost	tonth of an a	cre):0.5	otal area:	3 2	
	A. B.	is this project post	At a Larger (ommon Plan	tot bevelopment of sale (fc) i	9 L 103 L	110	
		If yes what is the n	revious state	permit number	· ? Previou	IS INPIDES HOLLIK	Der. SCR TO	
	_	LCP/ Overall Deve	elopment No	me:	7 Completion Date: 0 9/0	1/2 0 0 7		
	C.	Start Date (MM/D	on Indian La	unds? [] Yes [7	No If yes, name of reservation	n		
	E.	Type of Activity (c	heck all that	tapply):			•	
		□ Commercial	Resident	ial: Single-fami	ily Linear (Roads, utility line Site Preparation (No ne	es, etc.)	Other:	
	-	☐ Institutional	Resident	ial: Multi-tamil)	m or adjacent to this site? \Box Ye	es 🖾 No		
	G	Is this NOI being st	ubmitted in re	esponse to a N	Notice to Comply Issued by S.C.	DHEC ! LI	es 🖾 No	
	H.	Is any part of the	property loca	ated inside an	MS4 or urbanized area? 🕮 Yes	s □ No	¥ 2	5
		If yes, list the MS4	operator or (urbanized area	a name. CHARLESTON			
IV.	Wo	aterbody Informatio	<u>on</u>	CHURCH	CREEK Distance	to this waterh	ody (feet): 325'	
	A.	Nearest receiving	waterbody(a waterbodyle): BOHICKET CREEK	TO THIS WORKE	,007 (1001). <u>020</u>	
		B. Wetlands/ Water	ers of the Sta	ite				
				On the site?	If yes, delineated/identified?	Impacts?	Amount of impac	
		1. Waters of the U	J.S./ State	Yes □ No	☑ Yes ☐ No	☐ Yes ☐ No	Contraction of the last of the	et

☐ Yes ☐ No ☐ Yes. ☐ No ☐ Yes ☑ No a. Perennial stream(s) ☐ Yes ☐ No ☐ Yes ☐ No Ac Feet ☐ Yes ☐ No b. Intermittent stream(s) ☐ Yes ☐ No Feet ☐ Yes ☐ No Ac ☐ Yes ☐ No c. Ephemeral stream(s) ☐ Yes ☐ No Feet ☐ Yes ☐ No. Ac ☐ Yes ☐ No d. Jurisdictional wetlands ☐ Yes ☐ No ☐ Yes ☐ No Ac Feet ☐ Yes ☒ No 四 Yes 口 No

2. If yes for impacts in item B.1, has a USACOE permit been applied for or obtained for those impacts?

□ Yes □ No □ N/A If yes, list the permit/application number.

C.	Impaired Waterbodies Do stormwater (SW) discharges from the site drain to a watershed that drains to a DHEC WQ monitoring site (WQMS)
	is the dear the most current 303/d/ List for Impaired Waters? \(\times\) Yes \(\D\) NO
	a. If you for (1) is there an unimpaired WQMS between your site and the impaired ways at test in the
	to the state of the supplemental to the supple
	c. Will construction SW discharges from your site contain the pollutant(s) of impairment? □ Yes 內 No d. If yes for (c), will use of the selected BMPs ensure that the site's discharges will not contribute to or cause
	d. If yes for (c), will use of the selected BMPs ensure that the site's discharges with his detailed to the selected BMPs ensure that the site's discharges with his detailed to the selected BMPs ensure that the site's discharges with his detailed to the selected BMPs ensure that the site's discharges with his detailed to the selected BMPs ensure that the site's discharges with his detailed to the selected BMPs ensure that the site's discharges with his detailed to the selected BMPs ensure that the site's discharges with his detailed to the selected BMPs ensure that the site's discharges with his detailed to the selected BMPs ensure that the site's discharges with his detailed to the selected BMPs ensure that the site's discharges with his detailed to the selected BMPs ensure that the site's discharges with his detailed to the selected BMPs ensure that the site is discharged to the selected BMPs ensure that the si
	2. For which a TMDI (s) has been developed? [7] Yes [7] NO
	c If yes for (2) list the waterbody List the impairment(s).
	by the standard book attained for the impolitment(s) of LI (e). LI NO
	c. If no for (b), will construction SW discharges from your site contain the pollutant of impairment?
	☐ Yes ☐ No d. If yes for (c), are your discharges consistent with the assumptions and requirements of the TMDL(s)?
	El Ver El No
	e. If no for (d), will use of the selected BMPs ensure that the site's discharges will not contribute to or cause
	further water quality standard violations? Yes No No If yes, list the SCNW: Chuck Creek Are S.C. Navigable Waters (SCNW) on the site? Yes No If yes, list the SCNW: Chuck Creek
D.	Will any construction activities cross over or occur in under, or infough the schwy Li les M No
	If the describe activity to a road crossing sub-gallegus Hilly IIIV IIIV.
	Has an SCAIW permit been issued for this site? If Yes, for all activities If I I I I I I I I I I I I I I I I I I
	If yes, list permit number and corresponding activities.
٧.	Operator InformationA. SWPPP Preparer: BRYAN KIZERS.C. Registration #: 2 2 8 0 0Company/ Firm: B P BARBER & ASSOCIATESS.C. COA #: 0 0 2 0Mailing Address: 4016 SALT POINTE PK, S 210City: N. CHARLESTON State: S C Zip: 2 9 4 0 3
	Company/ Firm: B P BARBER & ASSOCIATES S.C. COA #: 0 0 2 0
	Mailing Address: 4016 SALT POINTE PK, S 210 City: N. CHARLESTON State: S C Zip: 2 9 4 0 3
	Phone: (Day) <u>8 4 3-7 6 7-4 6 0 2</u> (Mobile)(Fax)
	Email address (optional): B. Operator of Day-to-Day Site Activities [ODSA] (Company or person): ALLEN WILSON B. Operator of Day-to-Day Site Activities [ODSA] (Company or person): ALLEN WILSON
	Site Contact (if ODSA is company): LOAN FINDERS OF SC Site Contact (if ODSA is company): LOAN FINDERS OF SC Site Contact (if ODSA is company): LOAN FINDERS OF SC
	Mailing Address: 1830 SAVANNAH HIGHWAY City: CHARLESTON State: S_C Zip: 2 9 4 0 7
	Site Contact (if ODSA is company): LOAN FINDERS OF SC Mailing Address: 1830 SAVANNAH HIGHWAY City: CHARLESTON State: S C Zip: 2 9 4 0 7 Phone: (Day) 8 4 3-7 6 9-4 4 9 1 (Mobile) (Fax)
VI	Signatures and Cartifications
V	A Community of the swapp, of specifications and supporting calculations, forms, and reports are nerewith submitted
	and made a part of this application. I have placed my signature and seal on the design documents submitted signifying that I accept responsibility for the design of the version of the design of the system. Further, I certify to the best of my knowledge and signifying that I accept responsibility for the design of the version of the design of the system.
	belief that the decign is consistent with the requirements of 11tle 48. Chapter 14 of the Code of Laws of 50, 1770
	as amended, pursuant to Regulation 72-300 et seq., and in accordance with the terms and conditions of
0	SCR100000. (This should be person identified in Section V.A.)
	riedse Check Onc.
	RRYAN D. KITER JUNE 22800
	Printed name of SWPPP Preparer Signature of SWPPP Preparer S.C. Registration #
	B. I certify under penalty of law that this document and all attachments were prepared under my direction or supervision in
	designed to designed to designed the designed to designed the finds of the find the find of the find o
	submitted. Based on my inquiry of the person or persons who manage the system, of those persons directly responsible
	and complete. I am aware that there are significant penalties for submitting false information, including the possibility
	at the and imprisonment for knowing violations
	I hereby certify that all land-disturbing construction and associated activity pertaining to this site shall be accomplished pursuant to and in keeping with the terms and conditions of the approved plans and SCR100000. I also
	and the standard by the standard to the project for day-10-day collider the project to the proje
	a little sittle
	the site at all times for the purpose of on site inspections during the course of construction and to perform maintenance inspections following the completion of the land-disturbing activity. (See Section 122.22 of S.C. Reg. 61-9 for signatory
	authority information.)
	Mental Mental
	THE WAR THE TENER OF THE PERSON OF THE PERSO
	Printed page of Project/Owner/Operator Signature of Project Owner/ Operator Title/Position





PERMIT TO CONSTRUCT

Onsite Sewage Treatment and Disposal System

File Nbr2008010045 County: Charleston

Name: LAURA MCKENZIE

Type facility: HOUSE

Daily Flow (gpd): 600

Subdivision:

Block: 5 BRM

Lot: C-3A

c/o DAVID BROWN

894 RIDGE RD Address:

RIDGEVILLE, SC 29472

Site: 1740 DOMINIC DR

JOHNS ISLAND, SC 29455

Program Code: 362

System Code: 271 TM#: 279-00-00-323

Water Supply: PUBLIC

PERMIT TO CONSTRUCT SYSTEM SPECIFICATIONS

Tank Sizes (gal): Septic Tank: 1250

Pump Chamber: 1000

Grease Trap:

LTAR: .90 Trenches:Length (R): 120 Width (in): 120

Max. Depth (in): 15

Agg. Depth (in): 6

Min Pump Capacity: 15

13 gpm at

ft: of Head

SPECIAL INSTRUCTIONS/CONDITIONS

THIS PERMIT IS SITE SPECIFIC. ANY CHANGES TO THE SYSTEM MUST BE APPROVED BY DNEC, ANY UNAPPROVED CHANGES WILL VOID THIS PERMIT.

Do not drive or park over any part of the system.

No well allowed within 50 ft. of the system.

See ATTACHMENTS.

Note: If some bushes or trees need to be removed for the system to fit, replace those areas with clean topsoil before installing system.

* Permit Conditions Must be recorded at RMC office before final Approval of

PERMIT TO CONSTRUCT SYSTEM DIAGRAM (NTS) Wooden To Maybank Hwy. Fence. 601 102 Dominic Drive. Prop. Drive 663 Prop. Garages Prop, House " Sch. 40 PVC pipe (~1001) 1250 gal. 901 Pump Chamber Ex. 1000 gal Buildina

DHEC 1768 (817/2006)

Copies mailed
3-4-08

This Permit is Appealable Under the Administrative Procedures Act. This Permit will Expire and Become Null and Void Five (6) Years from the Issuance Date.

03-03-08



RESIDENTIAL FACILITIES UTILIZING A COMMON ONSITE WASTEWATER SYSTEM

PERMIT CONDITIONS

Application Number: 2008010045

Applicant: Laura McKenzie

Tax Map Number: 279-00-00-323

Address: 894 Ridge Rd. Ridgeville, SC 29472

Facility Type: Residential

Facility Location: 1740 Dominic Dr. Johns Island

I, the undersigned property owner, wish to construct a four (4) bedroom home in addition to an existing one (1) bedroom house currently located on the property. I hereby request permission from the South Carolina Department of Health and Environmental Control, hereinafter referred to as the Department, to discharge the combined sewage from these units into a single onsite wastewater system (system) which shall not exceed 600 gallons per day. I recognize that as the property owner, I am ultimately responsible for the operation and the maintenance of this system. I further understand and agree that fulfillment of this responsibility is feasible only when the system and all rental units remain under single ownership.

By making this request, I understand and agree that the APPROVED status of this system will remain in effect only while the property on which the units and system are located is owned by a single individual or company, and that this status will change to UNAPPROVED at such time as Title to any or all of the individual units or the system is transferred to separate owners. Should such transfer of Title ever occur, the units can only be occupied if they are connected to public sewer, if available, or if site conditions and building construction are such that the Department can issue Permits to Construct additional, individually owned systems to serve the units that have been sold. It is the owner's responsibility to construct and maintain the system in such a manner that hydraulic overloads and unauthorized discharges do not occur.

I further understand and agree that failure to comply with all of these Permit Conditions throughout the life of the system will result in the status of the system being considered UNAPPROVED, and will require that I take immediate action to vacate the premises.

I agree to record this document at the county office where deeds and related documents are recorded. I further agree to provide the County Health Department proof of recording <u>prior</u> to final approval of the installation of the septic system.

I have reviewed the above information and limitations for the proposed facility.	agree with the Onsite Wastewater System
Cienatus (Dust)	
Signature of Property Owner	Date
Witness (A)	Date
Witness (B)	Date
***************************************	华水水水水水水水水水水水水水水水水水水水水水水水水水水水水水水水水水水水水水水
STATE OF SOUTH CAROLINA) COUNTY OF CHARLESTON)	PROBATE
PERSONALLY appeared before me,	, and made oath
	iness (A)
that he saw the within-named	, sign, seal and as her/his
Property O act and deed, deliver the within-written Permit Cond	wner ditions for uses and purposes therein mentioned
and that _he with	, witnesses execution
Witness (B)	
thereof.	×
SWORN to me thisday of	, 200,)
	(L.S.)
Notary Public for South Carolina),
	Witness (A)
My Commission Expires:)

PERMIT TO CONSTRUCT-CERTIFICATE OF FINAL APPROVAL 2001030081 INDIVIDUAL SEWAGE TREATMENT AND DISPOSAL SYSTEM

AURA L. MCKENZIE Subdivision:

Lot and Block No:

Tax Map Number: 279-00-00-320

Site: 3761MAYBANK HIGHWAY

Contractor: Hanckel 515

Frank Number: 0388-01

..aceipt No: SYSTEM SPECIFICATIONS Lst. Daily Flow: 360 gpd

3757 MAYBANK HIGHWAY

OHNS ISLAND SC 29455

loading rate: 0.90 g/ft2 Tank Size(s): 1000 gal Lermitted System: 100

Termit Date: 04/02/01 By: 12

renches: No:

"otal length: 85 ft 72 in Width:

Laximum depth: 26 in

I terial: STONE Depth: 14 in

Lan pump cap: ___

ft head. SPECIAL INSTRUCTIONS

anotall as industral and to attach and

DO NOT DRIVE PARI DR BUILD ONER SYSTEM

ACTUAL INSTALLATION

T nk Manufacturer:

Knights F_pe Manufacturer:

Hancor Pump Manufacturer:

Nearest Actual Distances to:

Well: Public ft

Foundation: 51 ft Property Line Z' ft

Streams ___ ft

Impoundment:

Line No. Grade Readings

5.15

74-4011 ENCH

-> Church Grocek Bridge MAYBANK

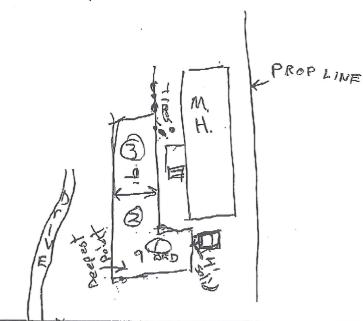
SKETCH OF ACTUAL INSTALLATION

Client Pick up

Low

MH

SITE



IPPROVAL IN NO WAY GUARANTEES THE LIFE OF THE SYSTEM OR THAT IT WILL FUNCTION PROPERLY UNDER ANY OR ALL CONDITIONS.

______ Date: 04/02/01 Code Number: 12 Amas R.E.S

Date: 5 /15/0/ Code Number: I RLESTON COUNTY ENVIRONMENTAL HEALTH

4050 BRIDGE VIEW DR (803) 740-0855

5/17/01 COPYR GAR LINXBIES

Lued by: _

Approved by:

HARLESTON, SC 29405 H 1739 (computer generated/10-7/92jb)

Water Supply: PUBLIC Facility: MH Fee Amount: \$60.00

TIVE

SKETCH OF RECOMMENDED INSTALLATION NOT TO SCALE

60

South Carollina

DHEC

Department of Neelth and Environmental Control

PERMIT TO CONSTRUCT - CERTIFICATE OF FINAL APPROVAL Onsite Sewage Treatment and Disposal System

Department of Health and Environmental Control	
Permit No.: 596-97	Type Facility: SFR (287) TMS#: 279-00-00-315
Name: RUSS Prider	10101 Address: 1850 ASH 104 Crossingsys. Category: 362-220
Subdivision: Reade >	Street: 3775 Moutor Section/Lot: 8-1 Type Water Supply: OUNTIC
SYSTEM SPECIFICATIONS Max. Est. Daily Flow: 2AO 000 Loading Rate: 2QOO 1712 Trenchea: Length: 135' Width: 35' Max. Bottom Depth: 12'-13'' Aggregate Depth: 5'' Min. Pump Capacity: 2 A gp at 1t of Head SPECIAL INSTRUCTIONS/CONDITION	PERMIT TO CONSTRUCT (NTS) Severe Bloge I work elevation of trench Aborners Dog pro
(1) See 0+100ned 8xee18 8xee18 (2) Do no1 exceed max 17 depth (3) 11011 dive 40012 # 21911100 (4) Slope 10 Cipe	CONDU TO THE OWNER OF THE OWNER OF THE OWNER OF THE OWNER OW
ACTUAL INSTALLATION	4-30-97 COOLES TO SOULED BY THE HEALTH DEPARTMENT PRIOR TO INSTALLATION.
Tank(s) Mfg.:	CERTIFICATE OF FINAL APPROVAL (NTS) LINSTONIA CONTROL (NTS)
Building: Property Line: Stream/Impoundment: Line No. Stubout: S/T Inlet: S/T Outlet:	- 740-0885 prior +0 construction - 340-0885 prior +0 construction
Property Line: 5 Stream/Impoundment: 5 Line No. Elevation Readings Stubout: 5/T Inlet: 5	29-12-13 and ser use one 17-12-013
Properly Line: Stream/Impoundment: Line No. Stubout: S/T Inlet: S/T Outlet: Call of Arrange Arra	The system or that it will function properly under any or all conditions.



South Carolina Department of Transportation

June 14, 2006 Charleston County Maintenance

Mr. Bryan Kizer, P.E. B.P. Barber & Associates 4016 Salt Point Parkway North Charleston, South Carolina 29405

.843/40PTPA

RE: Planned Development on Maybank Highway comprised of TMS # 279-00-00-315, -320, -322, and -323

Dear Mr. Kizer:

This letter is to inform you that I received the preliminary submittal for the above noted project. Please be aware that a full review has not been performed nor has an SCDOT Encroachment Permit been applied for or approved. Please refer to the SCDOT Access and Roadside Management Standards when developing the plans for the encroachment onto Maybank Highway.

When the plans are ready, please submit to this office an encroachment permit application as well as 2 full size sets of construction plans and a full review will be performed. If you should have any questions or would like to discuss this, please do not hesitate to contact me at (843) 740-1655 ext 532.

Sincerely,

Mick S. Rebovich, EIT Permit Coordinator

File: Maintenance/Charleston/nsr



South Carolina
Department of Transportation

2401 Maintenance Way North Charleston, SC 29406

RE:

Permit #: 43460 (SC-700)

Laura McKenzie

Dear Permitee:

The attached permit has been approved with the following stipulations:

- 1. The South Carolina Department of Transportation (SCDOT) shall be given the opportunity to attend any pre-construction conferences.
- 2. The SCDOT shall be notified of the date and time permitted work will begin. Notification of at least 48 hours must be given to the Department during office hours (8:00 am to 5:00 pm Monday through Friday). Written notification is required before work can begin. A fax-back notification form has been attached to assist with this requirement.
- 3. The contractor must include a traffic control plan for all lane closures and lane shifts: to include location, date and time. This must be received by the SCDOT 48 hours prior to the start time of the proposed work within the right-of-way.

Also, please note all provisions attached to or written on the approved permit, as well as the requirements outline on the back of the permit. Failure to comply with any of these provisions may result in stoppage of work, the permit being revoked, and/or the removal of all materials placed within the right-of-way at full responsibility of the permitee. Your cooperation is appreciated in this matter so that costly corrections may be avoided in maintaining the integrity of our transportation infrastructure.

Respectfully,

Christopher B. Gossett
Christopher B. Gossett

Resident Maintenance Engineer

Application for Encroachment Permit

S.C. Department of Transportation Form 637 (Rev 11/2003)

Permit Nbr: 43460

Amalic t.	Laura L M	oKonzi o		County: Cha	arleston	-	
Applicant:	Laura L M	CREIIZIE		Enter Road/Route	And then t	he corresponding Road N	ame
Street:	3775 Mayb	ank Highway		1. SC 700	1.	Maybank Highway	
City:	Charlesto	n	ě	1			
State & Zip:	SC, 29492						
Phone:	843-819-3	000	2	1			
State High 2. Type of Encrose	nway Right of ncroachment:	Way as shown and	described below:	Paved		SCDOT) for a permit for encre	oachm
Materialism	on of Location:						
			h side of the	Maybank Highway	on John's	s Island, just before	
		on to Wadmalaw					
***************************************					·····		
,,,,,,,,,,,,,,,,,,,,,,,,,,,,,,,,,,,,,,,							
				<u> </u>	- W		
(Allacii ske				houldor width cidowalle	and curb and a	utter location cignificant drainage	a etruct
arrow, right system.) 4. The unde	t of way width, a	and loction of the propo ant hereby requests	sed encroachment was the SCDOT to pe	ith respect to the roadwa	ay centerline ar	putter location, significant drainagnd the nearest intersecting road or right of way as described he rdance with the sketch attach	n the S erein. It
arrow, right system.) 4. The unde expressly	t of way width, a	and loction of the propo ant hereby requests	sed encroachment was the SCDOT to pe	ith respect to the roadwa	ay centerline ar	nd the nearest intersecting road o	n the S erein. It
arrow, right system.) 4. The unde expressly made a property of the appli way", "Si	rsigned applic understood th art hereof. icant agrees tandard Spec part hereof by	ant hereby requests at the encroachment to comply with anc ifications for High	s the SCDOT to pe nt, if and when con d be bound by the way Construction	rmit encroachment or structed, shall be instead of SCDOT's "A Policy ", the "General Prov	ay centerline ar the SCDOT talled in acco for Accomn visions" and	nd the nearest intersecting road o right of way as described he	erein. It ned he rays Ri ched h
arrow, right system.) 4. The unde expressly made a property made a property. "Si made a property is a property in the application in the application is a property in the application in the application is a property in the application in the application is a property in the application in the application is a property in the application in the application is a property in the application in the application is a property in the application in the application is a property in the application in the application is a property in the application in the application is a property in the application in the application is a property in the application in the application is a property in the application in the application is a property in the application in the application is a property in the application in the application is a property in the application in the application is a property in the application in the application is a property in the application in the application is a property in the application in the application is a property in the application in the application in the application is a property in the application in the application is a property in the application in the application is a property in the application in the application in the application is a property in the application in the appl	rsigned applic understood the art hereof. icant agrees a candard Spector art hereof by Way. cant hereby fur accidents or nice, use, mover armless from	ant hereby requests nat the encroachment to comply with and iffications for High reference, during wither agrees, and binjuries to persons, ing or removing of the and against any and	sed encroachment was the SCDOT to pent, if and when cond by the way Construction the installation, coinds his/her/its heir or damage to prophe physical appurt d all claims for personners.	rmit encroachment or structed, shall be instead of second or secon	on the SCDOT talled in accordance of sattives, successible way, that me dopperty damage	right of way as described he rdance with the sketch attach modating Utilities on Highward encroachment within the essors, assigns, to assume an any be caused by the construct the applicant agrees to indege which may be sustained by	erein. If ned he rays R ched he e SCD ny and ction, emnify
arrow, right system.) 4. The unde expressly made a property made a property for the application of the appl	rsigned applic understood the art hereof. icant agrees a candard Spector art hereof by Way. cant hereby fur accidents or nice, use, mover armless from	ant hereby requests nat the encroachment to comply with and iffications for High reference, during wither agrees, and binjuries to persons, ing or removing of the and against any and ion, maintenance or	sed encroachment was the SCDOT to pent, if and when cond be bound by the way Construction the installation, of the installation, of the physical appured all claims for pensive existence of said of the said of t	rmit encroachment or structed, shall be instead of second of secon	on the SCDOT talled in accordance of sattives, successible way, that me dopperty damage	right of way as described he rdance with the sketch attach modating Utilities on Highward encroachment within the essors, assigns, to assume an any be caused by the construct the applicant agrees to indege which may be sustained by	erein. It ned he rays R ched he e SCD ny and ction, emnify
arrow, right system.) 4. The unde expressly made a property made a property is made a property in the application of the appli	rsigned applic understood the art hereof. icant agrees tandard Spectart hereof by Way. cant hereby fur accidents or nee, use, mover here of the construction of the	ant hereby requests nat the encroachment to comply with and iffications for High reference, during wither agrees, and binjuries to persons, ing or removing of the and against any and ion, maintenance or	sed encroachment was the SCDOT to pent, if and when cond by the way Construction the installation, coinds his/her/its heir or damage to prophe physical appurt d all claims for personners.	rmit encroachment or structed, shall be instead of second of secon	on the SCDOT talled in accordance of sattives, successible way, that made herein, and operty damage SCDOT's rig	right of way as described he rdance with the sketch attach modating Utilities on Highw "Special Provisions", attach aid encroachment within the essors, assigns, to assume an lay be caused by the construit the applicant agrees to indege which may be sustained by the of way.	erein. It ned he rays Ri ched he e SCD ny and ction, emnify a
arrow, right system.) 4. The unde expressly made a property made a property in the application of the appli	rsigned applic understood the art hereof. icant agrees trandard Spectart hereof by Way. cant hereby fur accidents or nee, use, mover armless from the construction of	ant hereby requests nat the encroachment to comply with and iffications for Higher reference, during wither agrees, and be injuries to persons, ing or removing of the and against any and ion, maintenance or the complex of the compl	sed encroachment was the SCDOT to pent, if and when condition the bound by the way Construction the installation, of the installation, of the physical appured all claims for pent existence of said of the print or type) The print or type of the provision of the	rmit encroachment or structed, shall be instead of structed of structure, including the higher of structure of	tatives, successives, and the school of the	right of way as described he rdance with the sketch attach modating Utilities on Highw "Special Provisions", attach aid encroachment within the essors, assigns, to assume an lay be caused by the construit the applicant agrees to indege which may be sustained by the of way.	erein. It had he ways Riched he sCD my and ction, emnify y any p
arrow, right system.) 4. The unde expressly made a property made a property in the application of the appli	rsigned applic understood the art hereof. icant agrees tandard Spectart hereof by Way. cant hereby fur accidents or nee, use, mover armless from the construction of	ant hereby requests nat the encroachment to comply with and iffications for Higher reference, during wither agrees, and be injuries to persons, ing or removing of the and against any and ion, maintenance or the complex of the compl	sed encroachment was the SCDOT to pent, if and when condition the bound by the way Construction the installation, of the installation, of the physical appured all claims for pent existence of said of the print or type) The print or type of the provision of the	rmit encroachment or structed, shall be instead of structed of structure, including the higher of structure of	tatives, successives, and the school of the	right of way as described he rdance with the sketch attach modating Utilities on Highw "Special Provisions", attach aid encroachment within the essors, assigns, to assume an any be caused by the construit the applicant agrees to indege which may be sustained by the of way.	erein. It had he ways Riched he sCD my and ction, emnify y any p
arrow, right system.) 4. The unde expressly made a property maintenant of the application of the app	rsigned applic understood the art hereof. icant agrees tandard Spectart hereof by Way. cant hereby fur accidents or nee, use, mover armless from the construction of	ant hereby requests nat the encroachment to comply with and iffications for Higher reference, during wither agrees, and be injuries to persons, ing or removing of the and against any and ion, maintenance or the complex of the compl	sed encroachment was the SCDOT to pent, if and when condition the bound by the way Construction the installation, of the installation, of the installation, of the installation, of the physical appurent all claims for persecutive of said of the print or type) The print or type of the call the provision of SCDOT hereby a templated herein should be semplated to pent.	rmit encroachment or structed, shall be instead of structed of structure, including the higher of structure of	tatives, successives, and the school of the	right of way as described he rdance with the sketch attach modating Utilities on Highw "Special Provisions", attached encroachment within the essors, assigns, to assume analy be caused by the construct the applicant agrees to indege which may be sustained by the forward.	erein. It hed he ways Riched he sCD my and ction, emnify any any pand the mit sha
arrow, right system.) 4. The unde expressly made a property made a property in the application of the appli	rsigned applic understood the art hereof. Ideant agrees than a standard Spectart hereof by Way. Cant hereby fur accidents or nice, use, mover armless from the construction of the constr	ant hereby requests nat the encroachment to comply with and iffications for High reference, during wither agrees, and bi injuries to persons, ing or removing of the and against any and ion, maintenance or Aur A (Pleas request and subject attached hereto, the nless the work control (27 MA)	sed encroachment was the SCDOT to pent, if and when condition the bound by the way Construction the installation, of the installation, of the installation, of the installation, of the physical appurent all claims for persecutive of said of the print or type) The print or type of the call the provision of SCDOT hereby a templated herein should be semplated to pent.	rmit encroachment or structed, shall be instead of second injury and/or properation and mainted of second injury and/or properation on the second injury and/or properation.	tatives, successives, and the school of the	right of way as described he rdance with the sketch attach modating Utilities on Highw "Special Provisions", attach aid encroachment within the essors, assigns, to assume an any be caused by the construit the applicant agrees to indege which may be sustained by the of way.	erein. It hed he ways Riched he sCD my and ction, emnify y any pand the mit sha
arrow, right system.) 4. The unde expressly made a property made a property in the application of the appli	rsigned applic understood the art hereof. icant agrees thandard Spectandard S	ant hereby requests the encroachment to comply with and diffications for High reference, during wither agrees, and binjuries to persons, ing or removing of the and against any and ion, maintenance or the encry that t	sthe SCDOT to pent, if and when continued the bound by the way Construction the installation, of the installation, of the physical appured all claims for pent existence of said the print or type) The print or type) The print or type of to all the provision of the physical appured all claims for pent existence of said of the print or type of the print or type of the physical section all the provision of the print or type of	rmit encroachment or structed, shall be instead of score of structed, shall be instead of score of sco	ay centerline are in the SCDOT talled in acco for Accomm visions" and enance of sa tatives, succe thway, that m d herein, and operty damag SCDOT's rig Date: Title: and restriction ion for an eno	right of way as described he ridance with the sketch attach modating Utilities on Highward encroachment within the essors, assigns, to assume an any be caused by the construit the applicant agrees to indege which may be sustained by the of way.	erein. It hed he rays Riched he SCD my and ction, mnify y any pand the mit sha
arrow, right system.) 4. The unde expressly made a property made a property is made a property in the application of the appli	rsigned applic understood the art hereof. icant agrees thandard Spectandard S	ant hereby requests nat the encroachment to comply with and iffications for High reference, during wither agrees, and bi injuries to persons, ing or removing of the and against any and ion, maintenance or Aurian (Pleas request and subject attached hereto, the noises the work content and subject attached hereto, the noises the work content and subject attached hereto, the noises the work content and subject attached hereto, the noises the work content and subject attached hereto, the noises the work content and subject attached hereto, the noise the work content and subject attached hereto, the noise the work content and subject attached hereto, the noise the work content and subject attached hereto, the noise the work content and subject attached hereto, the noise the work content and subject attached hereto, the noise the work content and subject attached hereto, the noise the work content and subject attached hereto, the noise the work content and subject attached hereto, the noise the work content and subject attached hereto, the noise the work content and subject and subject attached hereto, the noise the work content and subject attached hereto, the noise the work content and subject attached hereto, the noise the work content and subject attached hereto, the noise the work content and subject attached hereto, the noise	sed encroachment was the SCDOT to pent, if and when condition the bound by the way Construction the installation, of the installation, of the physical appured all claims for pender existence of said of the print or type) The print or type) The print or type of the provision o	rmit encroachment or structed, shall be instead of second injury and/or properation and mainted of second injury and/or properation on the second injury and/or properation.	ay centerline are the SCDOT talled in accompliance of satisficatives, successives,	right of way as described he ridance with the sketch attach modating Utilities on Highward end encroachment within the essors, assigns, to assume an any be caused by the construct the applicant agrees to indege which may be sustained by the of way. 2/21/07 ons stated in the application a croachment permit. This permits the permits of the permits o	n the S rein. I had he rays R ched I he says R cy and y y any y y any y



Daniel C. Pennick, AICP Director FLANNING DEPARTMENT

843.202.7200 1.800.524.7832 Par: 843.202.7222 Lonnie Hamilton, III Public Services Building 4045 Bridge View Drive North Charleston, SC 29405.7464

· · · · · · · · · · · · · · · · · · ·
PERMIT APPLICATION: RESTRICTIVE COVENANTS AFFIDAVIT
1, Large McKenzie, have reviewed the restrictive [Print]
covenants applicable to Parcel Identification Number(s) 279-00-00-315 /323
located at (address) 1724 & 1740 Dominic Dive, and the
proposed permit application is not contrary to, does not conflict with, and is not
prohibited by any of the restrictive covenants, as specified in South Carolina
Code of Laws, Section 6-29-1145.
[Signature] 5/9/08 [Aura McKenzie [Print Name]
[Signature] [Date]
LAURA MCKenzie
[Print Name]
Explanation: Effective July 1, 2007, South Carolina Code of Laws Section 6-29-1145 requires local governments to inquire in the permit application, or in written instructions provided to the applicant, if a tract or parcel of land is restricted by a recorded covenant that is contrary to, conflicts with or prohibits an activity for which a permit is being sought. [Section 6-29-1145 is copied on the back of this page]
For Staff Use Only: Received by Date Application Number

www.charlestoncounty.org

May. 9. 2008 7:52AM NGE APPLICATION No. 4962 P. 3 NOTIFY: Planning Department 田 CASE Lonnie Hemilton, III Public Services Building 4045 Bridge Vlaw Drive PROPERTY INFORMATION North Charleston, SC 29405 (049) 202-7200 CURRENT DISTRICT REQUESTED DISTRICT 1-800-524-7832 COUNTY Fax: (849) 202-7333 PARCEL ID(S) / 79-00-00-LITYIAREA OF COUNTY REET ADDRESS Dominic ED RECORDED. AT RECORDED: DATE APPROVAL # OWNER-REPRESENTATIVE CEPLICANT HOME PHONE I...IL ADDRESS WORK PHONE L. Y, STATE, ZIP **CELL PHONE** OWNER HOME PHONE THER YHAN APPLICANT MAIL ADDRESS WORK PHONE CITY, STATE, ZIP CELLPHONE PRESENTATIVE HOME PHONE IF OTHER THAN APPLICANTS N. LADDRESS WORK PHONE /, STATE, ZIP CELL PHONE CERTIFICATION application will be returned to the Copy of Approved and Recorded Plat showing present boundaries of property applicant within ten (10) business days if these s are not submitted with the application or Copy of Current Recorded Deed to the property (Owner's signature must match documentation.) If any ere found to be maccurate: Fee \$150.00 plus \$10.00 per acre (Fees vary for Planned Developments.)) certify that is the authorized representative for my (our) zoning change request. I also accept the above requirements for submitting my zoning change application. To the best of my knowledge, all required information has been ded and all information is correct. Signalure of Owner(s) Applicant/Representative (If other than owner) AL Jer's Signature Date Zoning inspector's Signature Dale OFFICE USE ONLY is parcel been cited for a zoning violation? Application Number coning change applications been submitted previously for this property? Date Submitted e Number Date App/Dis Amount Received Cssh7 Check?

Cas Number

App/Dis

Receipt Number



Jerome Murray Chairman

PLANNING COMMISSION

843.202,7200 1,800,524,7832 Para 843,202,7222 Lonnie Hamilton, III Public Services Building 4045 Bridge View Drive North Charleston, SC 29405-7464

MEMORANDUM

TO:

Planned Development Applicants

FROM:

Jerome Murray, Chairman, Charleston County Planning Commission

DATE:

May 11, 2005

SUBJECT:

Community Outreach and Planned Development Applications

We highly recommend that applicants for zoning change requests to the Planned Development (PD) Zoning District work with the community to inform them of the request, in order to potentially gain their support for such projects.

Please contact me, Jerome Murray, Chairman of the Charleston County Planning Commission (843-224-2938), to discuss the results of this outreach prior to the Planning Commission meeting for which your case is scheduled.

Your signature below indicates that you have read and understood this recommendation.

Jana mikerip	5/8/08
Owner Signature	Date '
Applicant Stockture	5/8/08 Date
Applicant Signature (If other than) the owner)	
Reference Zoning Change Request:	PD:
JM/jb	

www.charlestoncounty.org



BP Barber

4016 Salt Point Parkway, Suits 200

North Charleston, SC 29405

Phone: (843) 767-4602 Fax: (843) 767-4723

CONFIDENTIALITY NOTE

The information contained in this telecopy message is being transmitted to and is intended only for the use of the individual named below. If the reader of this message is not the intended recipient, you are hereby advised that any dissemination, distribution or copy of this telecopy is strictly prohibited. If you have received this telecopy in error, please immediately notify us by telephone and destroy this telecopy message.

FACS	SIMILE TRANSMISSIO	ON
To: LANEA MCK	Project Nar	ate: 5/8/08 me:
Fax No.: 559 - 2395 From: Byac Krack Reference: Number of pages including this page: 4	Project I	No:
Message:		
Please Fax Back	6 167-4723	
•	BKIZER	
Atte	Original	Г Not Mailed Г Mailed

** PLEASE CALL THE OPERATOR (IDENTIFIED ABOVE)
IF YOU HAVE DIFFICULTY WITH THIS TRANSMITTAL*

ZONING CHANGE APPLICATION NOTIFY: 1. -Ħ Planning Department Lounde Hamilton, III PD CASE Public Services Building 4045 Bridge Vlew Drive PROPERTY INFORMATION North Charleston, SC 29405 (843) 202-7200 1-800-524-7832 REQUESTED DISTRICT Fax: (843) 202-7222 COUNTY SOUTH CAROLINA PARCEL ID(S) CITY/AREA OF COUNTY Johns Estono STREET ADDRESS DEED RECORDED: PAGE PLAT RECORDED: PAGE DATE APPROVAL# APPLICANT—OWNER—REPRESENTATIVE . HOME PHONE APPLICANT WORK PHONE MAIL ADDRESS CELL PHONE CITY, STATE, ZIP OWNER HOME PHONE (IF OTHER THAN APPLICANT) MAIL ADDRESS WORK PHONE CITY, STATE, ZIP CELL PHONE REPRESENTATIVE HOME PHONE IIF OTHER THAN APPLICANT MAIL ADDRESS WORK PHONE CITY, STATE, ZIP CELL PHONE CERTIFICATION This application will be returned to the Copy of Approved and Recorded Plat showing present boundaries of property applicant within ten (10) business days if these Copy of Current Recorded Deed to the property (Owner's signature must match documentation,) items are not submitted with the application or If any are found to be inaccurate: Fee \$150.00 plus \$10.00 per acre (Fees vary for Planned Developments.) I (we) certify that is the authorized representative for my (our) zoning change request. I also accept the above requirements for submitting my zoning change application. To the best of my knowledge, all required information has been porall information is correct. Signature of Applicant Representative (If other than owner) Planher's Signature Date Zoning Inspector's Signature OFFICE USE ONLY Has this parcel been cited for a zoning violation? Application Number Have zoning change applications been submitted previously for this property? Date Submitted Date App/Dls Amount Received Cash? Check?

Receipt Number

2. Case Number

Date

App/Dis



Daniel C. Pennick, AICP Director

PLANNING DEPARTMENT

843.202.7200 1.800.524.7832 Fax: 843.202.7222 Lonnie Hamilton, III Public Services Building 4045 Bridge View Drive North Charleston, SC 29405-7464

PERMIT APPLICATION: RESTRICTIVE COVENANTS AFFIDAVIT

, Al w. Isov , have reviewed the restrictive [Print]
covenants applicable to Parcel Identification Number(s) 279-00-00-32,0
located at (address) 1728 Doninic DA. John F, and the
proposed permit application is not contrary to, does not conflict with, and is not
prohibited by any of the restrictive covenants, as specified in South Carolina
Code of Laws, Section 6/29-1145.
(Man 14/12/08
[Signature] [Date]
() Alon J. W. Son
[Print Name]
Explanation: Effective July 1, 2007, South Carolina Code of Laws Section 6-29-1145 requires local governments to Inquire in the permit application, or in written instructions provided to the applicant, if a tract or parcel of land is restricted by a recorded covenant that is contrary to, conflicts with or prohibits an activity for which a permit is being sought, [Section 6-29-1145 is copied on the back of this page]
For Staff Use Only:
Received by Date Application Number



Jerome Murray Chairman

PLANNING COMMISSION

843,202,7200 1.800,524,7832 Fax: 843.202.7222 Lonnie Hamilton, III Public Services Building 4045 Bridge View Drive North Charleston, SC 29405-7464

MEMORANDUM

TO:

Planned Development Applicants

FROM:

Jerome Murray, Chairman, Charleston County Planning Commission

DATE:

May 11, 2005

SUBJECT:

Community Outreach and Planned Development Applications


We highly recommend that applicants for zoning change requests to the Planned Development (PD) Zoning District work with the community to inform them of the request, in order to potentially gain their support for such projects.

Please contact me, Jerome Murray, Chairman of the Charleston County Planning Commission (843-224-2938), to discuss the results of this outreach prior to the Planning Commission meeting for which your case is scheduled.

Your signature below indicates that you have read and understood this recommendation.

Applicant Signature Date (If other than the owner) Reference Zoning Change Request:

JM/jb





Appendix A-