Post & Courier

CHARLESTON COUNTY COUNCIL ZONING PUBLIC HEARING Tuesday, May 9, 2017 at 6:30 PM

Charleston County Council will hold a public hearing on Tuesday, May 9, 2017 at 6:30 pm in County Council Chambers (located on the second floor of Lonnie Hamilton, III Public Services Building, 4045 Bridge View Drive, North Charleston, SC 29405) on the following zoning map amendment request:

<u>ZREZ-02-17-00049</u>: Request to amend PD-156, Dunmeyer Hill Estates, located at 387 Dunmeyer Hill Road (TMS 385-15-00-014) to reduce the right-of-way buffer requirements (Property size: 4.62 acres).

More information may be obtained on-line at the Charleston County Web Site (www.charlestoncounty.org) or by contacting the Charleston County Planning Department at (843) 202-7200. This Public Notice is in accordance with Section 6-29-760 of the Code of Laws of South Carolina.

Beverly T. Craven Clerk of Council

Dunmeyer Hill Estates Planned Development (PD-156A): Case History

Planning Commission: April 10, 2017 Public Hearing: May 9, 2017 Planning and Public Works Committee Meeting: May 18, 2017 1st Reading: May 23, 2017 2nd Reading: June 6, 2017 3rd Reading: June 20, 2017

CASE INFORMATION

Location: 387 Dunmeyer Hill Road, North Area

Parcel Identification: 385-15-00-014

Council District: 6

Property Size: 4.62 acres

<u>Application:</u> Request to amend PD-156, Dunmeyer Hill Estates to reduce the right-of-way buffer from 20 feet to 10 feet along residential lots abutting Dunmeyer Hill Road.

Zoning History:

In November 2016, County Council approved a request to rezone the property from Single-Family Residential 4 (R-4) to PD-156, Dunmeyer Hill Estates, which allows for a 28-lot subdivision of single-family homes with common open space.

<u>Adjacent Zoning</u>: Adjacent properties to the west, south, and east are zoned R-4 and contain residential or civic/institutional uses. Adjacent properties to the northeast are zoned Community Commercial (CC) and contain commercial businesses or are undeveloped.

Overview of Requested PD Amendments:

The applicant is requesting to amend PD-156, Dunmeyer Hill Estates to reduce the right-of-way buffer for residential lots abutting Dunmeyer Hill Road from 20 feet to 10 feet. Outside of these lots along Dunmeyer Hill Road, the 20-foot buffer will remain intact. Along the residential lots abutting Dunmeyer Hill Road, the buffer, while reduced, shall still meet the S2 plant density requirements (two canopy trees, four understory trees, thirty shrubs, and two street trees per 100 linear feet).

<u>Municipalities Notified/Response</u>: The City of North Charleston, Town of Summerville, Town of Lincolnville, Berkeley County, and Dorchester County were notified of the request and have not responded.

STAFF RECOMMENDATION

According to Section §4.23.9 E (9) of the *Zoning and Land Development Regulations Ordinance* (*ZLDR*), applications for PD Development Plans may be approved only if County Council determines that the following criteria are met:

- A. The PD Development Plan complies with the standards contained in this Article; Staff response: The requested amendment to the Planned Development Zoning District complies with the standards contained in ZLDR Article 4.23.
- B. The development is consistent with the intent of the *Comprehensive Plan* and other adopted policy documents; and *Staff response: The approved Planned Development (PD) is consistent with the intent of the Comprehensive Plan, which recommends Urban/Suburban Mixed Use future land use*

designation for the subject property. This designation "encourages compatible mixed use development and a general land use pattern that includes a variety of housing types, retail, service, employment, civic, and compatible industrial uses..." The requested amendment to decrease the right-of-way buffer for residential lots abutting Dunmeyer Hill Road does not change the intent of the originally approved PD; therefore, the request remains consistent with the Comprehensive Plan.

C. The County and other agencies will be able to provide necessary public services, facilities, and programs to serve the development proposed, at the time the property is developed. Staff response: Letters of coordination included in the approved PD guidelines demonstrate that the County and other agencies will be able to provide necessary public services, facilities, and programs to serve the proposed development. The requested PD amendment does not alter the provision of services.

Staff recommends approval with the following condition:

• Update sketch plans to reflect reduced right-of-way buffer.

PLANNING COMMISSION MEETING: APRIL 10, 2017

Recommendation: Approval with the following condition (vote: 7 to 0)

1. Update sketch plans to reflect reduced right-of-way buffer.

Notifications:

A total of 564 notification letters were sent to owners of property located within 300 feet of the boundaries of the subject parcel and individuals on the North Area and ZLDR/Comprehensive Plan Interested Parties List on March 24, 2017. Additionally, this request was noticed in the *Post & Courier* on March 24, 2017.

Charleston County Zoning Map Amendment Request

Public Hearing – May 9, 2017 nning & Public Works Committee – May 18, 2017

Ρ

Case ZREZ-02-17-00049

- North Area: 387 Dunmeyer Hill Road
- Parcel I.D.: 385-15-00-014
- Request to amend PD-156, Dunmeyer Hill Estates, to reduce the right-of-way buffer from 20 feet to 10 feet along residential lots abutting Dunmeyer Hill Rd.
- Applicant:

Earthsource Engineering 886 Johnnie Dodds Blvd, Ste. 200 Mount Pleasant, SC 29464

• Owner:

Cloverleaf Properties, LLC

49 Ocean Point Drive Isle of Palms, SC 29451

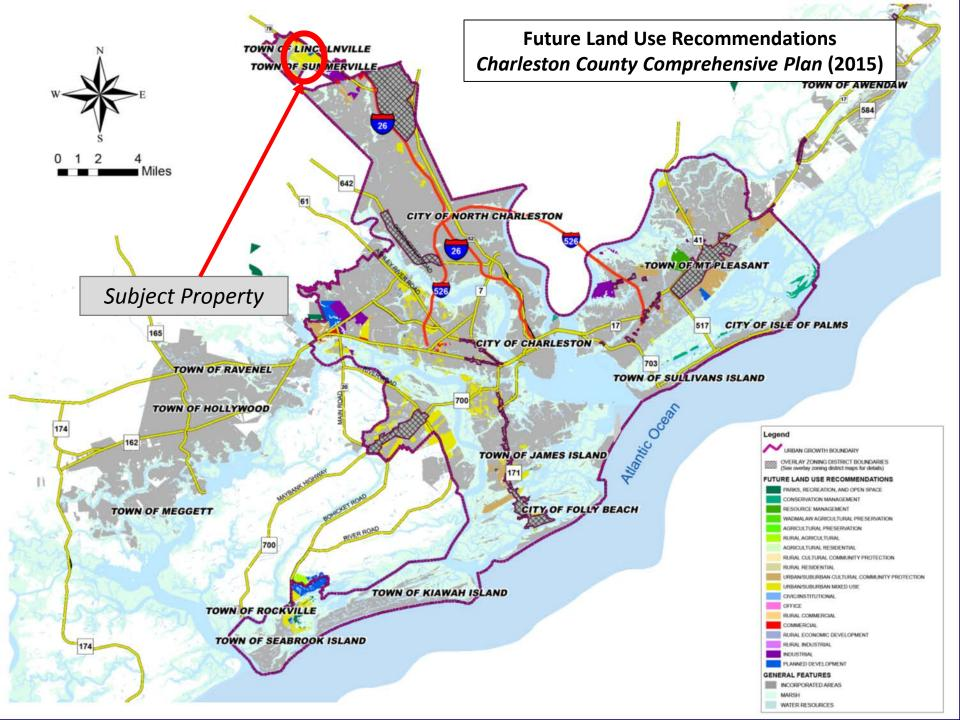
Property Size:

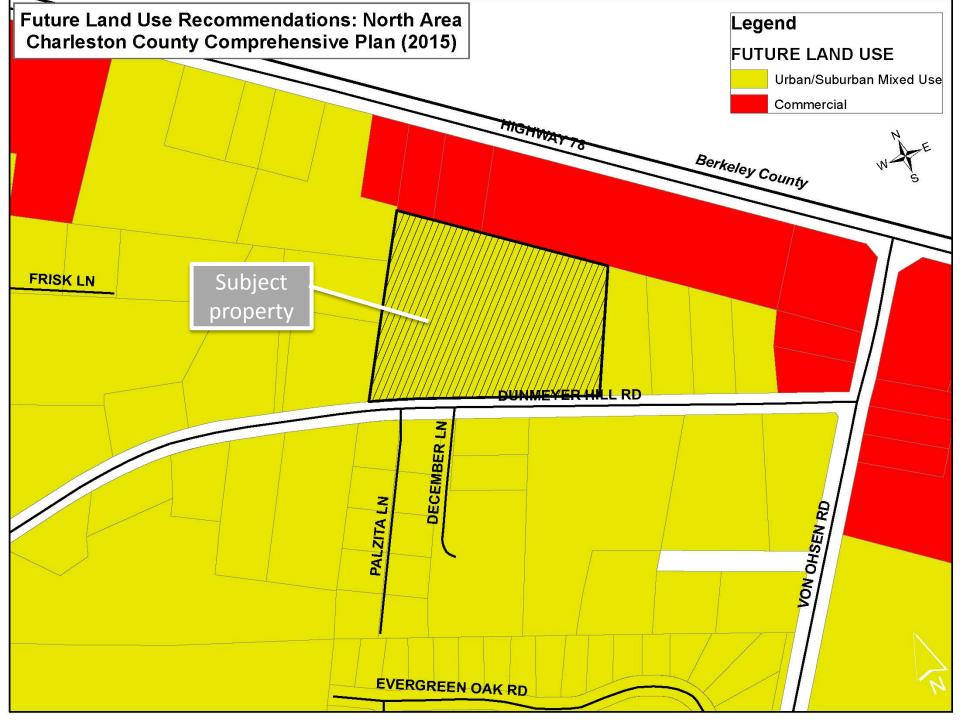
4.62 acres

Council District: 6

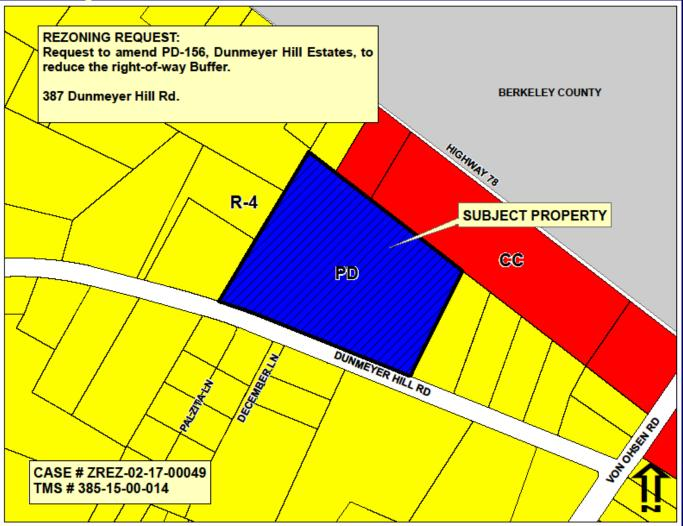
Zoning History

- November 2016: County Council approved a request to rezone the subject property from Single-Family Residential 4 (R-4) to PD-156, Dunmeyer Hill Estates
 - PD-156 allows for a 28-lot subdivision of singlefamily detached residences with approx. 1.4 acres of common open space





Area Description



The subject property is zoned PD-156 and is currently vacant. Adjacent properties to the west, south, and east are also zoned R-4 and contain residential or civic/institutional uses. Adjacent properties to the northeast are zoned Community Commercial (CC) and contain commercial businesses or are undeveloped.

Subject Parcel to the North



Subject Parcel to the West



Photos



1 – Subject Property

2 – Subject Property



Photos



3 – Adjacent Property

4 – Adjacent Property



Photos



5 – Adjacent Property

6 – Adjacent Property

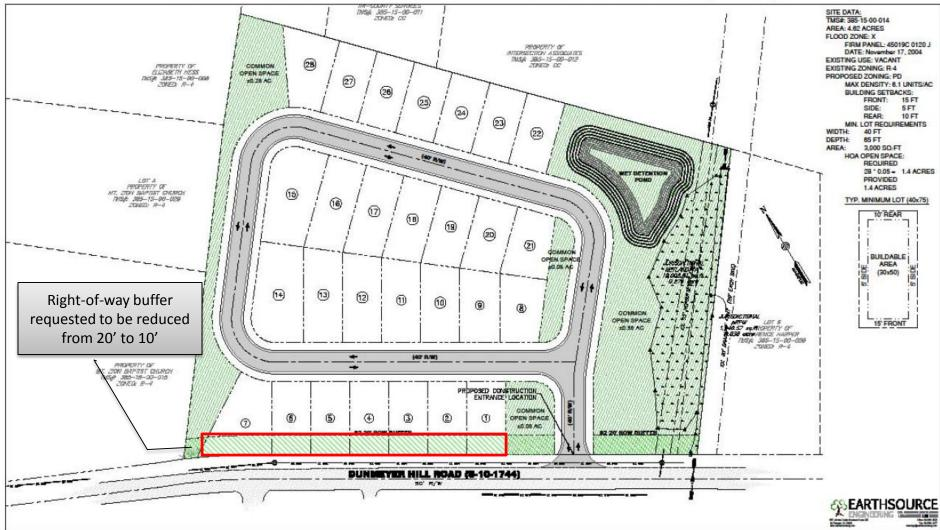


ZREZ-02-17-00049 Requested PD Amendment

- Reduce the right-of-way buffer for residential lots along Dunmeyer Hill Road from 20 feet to 10 feet
 - While the buffer is reduced, the S2 plant density requirements shall still be met (two canopy trees, four understory trees, thirty shrubs, and two street trees per 100 linear feet)
- Outside of these lots, a 20-foot buffer shall be planted and maintained

ZREZ-02-17-00049 Requested PD Amendment

DUNMEYER HILL ESTATES CONCEPTUAL SKETCH PLAN FOR PLANNED DEVELOPMENT (28 Lots)



Approval Criteria and Recommendation

According to Section §4.23.9 E (9) of the *Zoning and Land Development Regulations Ordinance* (*ZLDR*), applications for PD Development Plans may be approved only if County Council determines that the following criteria are met:

- **A.** The PD Development Plan complies with the standards contained in this Article; Staff response: The requested amendment to the Planned Development Zoning District complies with the standards contained in ZLDR Article 4.23.
- B. The development is consistent with the intent of the *Comprehensive Plan* and other adopted policy documents; and

Staff response: The approved Planned Development (PD) is consistent with the intent of the Comprehensive Plan, which recommends Urban/Suburban Mixed Use future land use designation for the subject property. This designation "encourages compatible mixed use development and a general land use pattern that includes a variety of housing types, retail, service, employment, civic, and compatible industrial uses..." The requested amendment to decrease the right-of-way buffer for residential lots abutting Dunmeyer Hill Road does not change the intent of the originally approved PD; therefore, the request remains consistent with the Comprehensive Plan.

C. The County and other agencies will be able to provide necessary public services, facilities, and programs to serve the development proposed, at the time the property is developed.

Staff response: Letters of coordination included in the approved PD guidelines demonstrate that the County and other agencies will be able to provide necessary public services, facilities, and programs to serve the proposed development. The requested PD amendment does not alter the provision of services.

Staff Recommendation | Approval with one condition: Update sketch plans to reflect reduced right-of-way buffer.

Planning Commission Recommendation:

- Approval with one condition (Vote: 7-0)
 - Update sketch plans to reflect reduced right-ofway buffer.

Notifications

 564 notifications were sent to owners of property located within 300 feet of the boundaries of the subject parcel and individuals on the North Area and ZLDR/Comprehensive Plan Interested Parties List on March 24, 2017 and April 21, 2017.

 Request advertised in the *Post & Courier* on March 24, 2017 and April 21, 2017.

• Signs posted on the property on April 21, 2017.

Charleston County Zoning Map Amendment Request

Public Hearing – May 9, 2017 Planning & Public Works Committee – May 18, 2017

				LICATI	ON			
CASE ZREZ	-02-	17-0002	19 PD_1	56				Zoning/Planning Department Lonnie Hamilton, III
	PROF	PERTY INF	ORMAT	ION			<u>ПЩП</u>	Public Services Building 4045 Bridge View Drive North Charleston, SC 29405
CURRENT DISTRICT	PD -	54 RE	QUESTED	DISTRICT PD	-156	A CHARL	ESTON	(843) 202-7200 1-800-524-7832
PARCEL ID(S) 385-	15-00-	-014				SOUTH CA	AROLINA	Fax: (843) 202-7222
CITY/AREA OF COUN	TY Lac	dson		and an				
STREET ADDRESS	Du	nmeyer Hil	I Road					ACRES _4.62
DEED RECORDED:	BOOK	0458	PAGE	410	DATE	2/20/15		
PLAT RECORDED:	BOOK	EA	PAGE	364	DATE	12/16/94 AP	PROVAL # _	
÷		AF	PLICA	NT-OWNE	R—REPI	RESENTATIV		
APPLICANT	Earths	ource Engir	neering-	Wofford Strik	oling	HOME PHONE		
MAIL ADDRESS		886 Johnnie Dodds Blvd., Suite 200			WORK PHONE	843-881-	0525	
CITY, STATE, ZIP	Mount	Pleasant, S	C 29464	4		CELL PHONE		
				-		EMAIL	striblingw	@earthsourceeng.com
OWNER		rleaf Proper	ties, LLC	C-Lawrence	Doyle	HOME PHONE		
MAIL ADDRESS	49 Oc	ean Point I	Drive			WORK PHONE		
CITY, STATE, ZIP	Isle of	Palms, SC	29451			CELL PHONE	734-558-	3877
						_EMAIL	lpdiii@m	sn.com
REPRESENTATIVE	Same	as Applicant				HOME PHONE		
MAIL ADDRESS	,					WORK PHONE		
CITY, STATE, ZIP						CELL PHONE		
						EMAIL		
				CERTIF	ICATION	ī		
This application will b	o volumo o	d to the				l Plat showing prese		
applicant within fifteer	n (15) bus	siness days if		by of <u>Current Rep</u> by of <u>Signed Re</u>			ner's signature	e must match documentation.)
application or if any a				y of <u>Signed Pos</u>				
maccurate.			√ <u>Fee</u>	\$150.00 plus \$	10.00 per acı	re (Fees vary for Pla	nned Develop	ments.)
I (we) certify that Ear	rthsour	ce Engineer	ing	is t	he authorize	ed representative f	or my (our) za	oning change request. I also
Record of the second se	uirements	s for submittin						quired information has been
		0011001.	212	LI III		NHH-		7-74-17
Signature of Owner(s)		1	Date	e Signat	ure di Appli	cant/ Representati	ve (if other tha	in owner) Date
Indrea He	aux	Sona	2/21	1117				
'Planner's Signature		\mathcal{J}	l Dat	el Zoning	g Inspector's	s Signature		Date
	4			OFFICE	USE ONI	<u>.Y</u>		
Amount Received	* 30	9.24	_Cash ?	Ch Ch	eck?	2436 11	nvoice Numb	er TRC-114228-
			a construction of the second sec					28-02-2017

Dunmeyer Hill Estates

Planned Development Guidelines

Charleston County, SC

May 15, 2016

Amended: February 24, 2017

DUNMEYER HILL ESTATES CONCEPTUAL SKETCH PLAN W/ AERIAL FOR PLANNED DEVELOPMENT



OWNED BY:

Cloverleaf Properties, LLC 49 Ocean Point Drive Isle of Palms, SC 29451 (734) 558-3877

PREPARED BY:

Earthsource Engineering 886 Johnnie Dodds Blvd., Suite 200 Mount Pleasant, SC 29464 (843) 881-0525

Table of Contents

1.	Planner	d Development Name	Page 1
2.		ent of Objectives	1
3.		nd Results	1
4.		prmation	3
5.		ed Land Uses	3
6.		um Density	4
7.		Assessment/Analysis	4
8.	Traffic S	-	4
9.		pment Schedule	5
10.	Open S		5
11.	Streets	•	5
12.	Compli	ance with the ZLDR	5
13.	Historic	al and Architectural Survey	6
14.	Letters of	of Coordination	6
15.	Dimens	ional Standards	6
16.	Archite	ctural Guidelines	6
17.	Lots to A	Abut Common Open Space	6
18.	Access		7
19.	Areas D	Designated for Future Use	7
20.	Signs		7
21.	Parking		7
22.	Tree Pro	otection	7
23.	Resourc	ce Areas	8
24.		on Open Space	8
25.		Dwners Association (HOA)	8
26.		nal Guidelines	9
	1.	Site Lighting	9
	2.	Garbage Disposal	9
	3.	Building Height	9
	4.	Additional Building & Vehicular Limits	9
	5.	Landscaping & Buffer Requirements	9
27.	Append		9
	1.	Location Map	10
	2.	Current Charleston County Zoning Map	11 12
	3.	Survey of Tracts Including Trees	
	4. E	Conceptual Sketch Plan	13
	5.	Conceptual Sketch Plan w/ Aerial Conceptual Landscape Plan	14
	6. 7.	Conceptual Utility & Drainage Plan	15 16
	7. 8.	Typical Single Family Residential Elevation	10
	9.	Historical and Architectural Survey	18
	10.	Recorded Plat of Property	10
	10.	Letter of Coordination - SCDOT	20
	12.	Letter of Coordination - Town of Lincolnville PW	21
	13.	Letter of Coordination - North Charleston Sewer District	22
	14.	Letter of Coordination - Chas. County Public Works	23
	15.	Letter of Coordination - USACOE	24
	16.	Letter of Coordination - Chas. County Stormwater Div	25
	17.	Letter of Coordination - Chas. County Roads Div	26
	18.	Letter of Coordination - Chas. County School District	27
	19.	Letter of Coordination - CARTA	28
	20.	Letter of Coordination - Fire Department	29
	21.	Letter of Coordination - SCEG	30
	22.	Referenced ZLDR	31

1. <u>Planned Development Name</u>

Dunmeyer Hill Estates

2. <u>Statement of Objectives</u>

The subject property is located off Highway 78 in Charleston County, South Carolina and currently contains one parcel of land equaling 4.62 acres. The parcel is currently zoned Single Family Residential 4 (R-4) Zoning District. The intent of this application is to create a Planned Development for the entire 4.62 acre project, giving the developer flexible lot standards and increased density.

Current Condition: 4.62 Acres (Zoned R-4)	TMS: 385-15-00-014 (TBD Dunmeyer Hill Road)
Proposed Condition: 4.62 Acres (Zoned PD)	TMS: 385-15-00-014 (TBD Dunmeyer Hill Road)

PD Zoned project proposes a maximum of 28 dwelling units on 4.62 acres with a maximum density of 6.1 units/acre. Minimum required open space for the PD Zoned residential project to be 0.05 acres per lot (total = 1.4 acres).

3. Intent and Results

The proposed residential use is consistent with the area and meets the objectives of the Charleston County Zoning and Land Development Regulations Section 4.23.9.E.4.a.iii. This application will meet the applicable criteria of Section 4.23.9.E.4.a.iii by preserving as much of the forest and natural areas as possible, keeping most of the trees on the property, and maintaining a good deal of open space. The Planned Development is also consistent with the intent of the Comprehensive Plan and other adopted policy documents since the property will preserve the natural resources, such as large trees and wetlands, while providing for the expansion and growth of Charleston County. Charleston County and other agencies will be able to provide necessary public services, facilities, and programs to serve this development at the time it is developed. The property is currently an undeveloped parcel with sparse trees and has both a sanitary sewer and a storm drainage easement that run along the eastern property boundary

The intent of the Dunmeyer Hill Estates is to create a unique housing system they plan to build on the property for smaller custom built modular homes that will provide a very cost efficient product that is built at a higher quality than stick built homes with faster production.

The proposed development will meet the objectives contained in ZLDR Section 4.23.4, as listed below. A brief description for meeting objective has been provided.

- A. A maximum choice in the types of environment available to the public by allowing a development that would not be possible under the strict application of the standards of this Ordinance that were designated primarily for development on individual lots;
 - The Dunmeyer Hill Estates project will provide a product line and environment not readily available near the project area. The higher

Dunmeyer Hill Estates

Planned Development Guidelines

density development will create a more affordable housing product, which according to the developer's market studies, is very much needed for potential home buyers in this location.

- B. A greater freedom in selecting the means to provide access, light, open space and design amenities;
 - By creating this planned development, there will be an emphasis on creating useable open space and design standards not available through the use of existing zoning ordinances.
- C. Quality design and environmentally sensitive development by allowing development to take advantage of special site characteristics, locations and land use arrangements;
 - Existing site topography and features allow this site to sensitive to the environment. By utilizing existing site slopes throughout our proposed layout, the design will minimize sizing of storm drainage infrastructure.
 Proposed layout will avoid detrimental impact to wetlands features.
- D. A development pattern in harmony with the applicable goals and strategies of the Comprehensive Plan;
 - The Future Use according to the Comprehensive Plan designates this area as Urban/Suburban Mixed Use. This use encourages more dense development, such as an M8 Zoning (8 units/acre). The proposed development would be in keeping with the Comprehensive Plan.
- E. The permanent preservation of common open space, recreation areas and facilities;
 - By adaptation of this planned development, 30% of the site will be preserved as common open space. This open space will be intended for resident use.
- F. An efficient use of the land resulting in more economical networks of utilities, streets, schools, public grounds and buildings, and other facilities;
 - Site design utilizes a single loop road with double loaded lots throughout the majority of the project. This allows for utility service to serve both sides of the road, avoiding excess utility extensions. Site design provides a cost efficient approach to developing the lots.
- G. A creative approach to the use of land and related physical facilities that results in better development and design and the construction of amenities;
 - The site design has utilized the existing topography, which drains towards the project's stormwater outfall ditch on the easternmost property line. The largest proposed open space surrounds and includes our stormwater pond. Providing our stormwater detention adjacent to this outfall feature is an efficient design and provides a nice feature within the open space. Pond defined as a wet detention pond which will maintain a static water level.
- H. A development pattern that incorporates adequate public safety and transportation-related measures in its design and compliments the developed properties in the vicinity and the natural features of the site.
 - The proposed design incorporates road design in which public safety providers will have access. Police, fire & emergency response travel will not be impeded by the proposed design.

Additional objectives of the Planned Development include:

• Creating an affordable neighborhood with quality homes that are well

Dunmeyer Hill Estates

Planned Development Guidelines

thought out and sensitive to surrounding neighbors.

- Creating walkability throughout the development through the use of sidewalks and trails that will connect the residential to the open spaces providing for safety and encouraging outdoor activity.
- Providing meaningful open space that ties together and allows additional buffering from neighbors and is environmentally sensitive.
- Allowing for street trees that enhance the neighborhood.
- Reducing lot sizes and setbacks to create a compact and walkable community and provide flexibility to work around natural site features

Residential Description

The residential portion of the property is made up of 4.62 acres total with a maximum of 3.22 acres for housing as shown on the Conceptual Site Plan attached as the Appendix 4. The intent is to develop this as single family residential home sites which are being eagerly sought in this area. The development will incorporate a single HOA road that circulates the neighborhood, along with open space areas connected with sidewalks and trails around planned storm water pond. The road will either be privately owned and maintained by an HOA or offered for acceptance into the public road system (complying with all processes and requirements for such offerings). The intent is to preserve the natural beauty of the land while allowing it to be developed for residential dwellings and an active community positioned in a growing area of the County. The later sections of this document will further outline the preservation, building height restrictions, density, and other restrictions for this development.

Open Space Description

"Open Space" and "Common Open Space" are defined as any land dedicated to the public or designated by thte development plan for the use, benefit and enjoyment of all residents of the development.

The open space for this development was designed to create an active neighborhood that stands apart from others in the area. With approximately 30% of the neighborhood preserved in open space in ponds, wetlands, and HOA green space, there will be a substantial area for residents to enjoy outdoor activities. Playground area, passive parks along with sidewalks and trails connecting these areas will provide residents with multiple options for activity without having to leave the development.

4. <u>Site Information</u>

Total Acreage = 4.62 Acres

Highland Acreage = 4.306* Freshwater Wetland Acreage = 0.314*

* USACOE Coordination provided in Appendix 15.No OCRM critical line present on-site.

5. <u>Proposed Land Uses</u>

Project limited to Single Family Detached Residential homes. Accessory structures such as (but not limited to) sheds, garages, pools and decks will be allowed and must comply with the applicable accessory structure requirements of this PD and the Charleston County ZLDR. Accessory Dwelling Units (ADU's) are not permitted.

Subdivision of lots shall comply with ZLDR Chapter 8.

6. <u>Maximum Density</u>

ZLDR Section 4.23.6.A.2.a states:

The underlying zoning district is Single Family Residential(R-4). A max density of not more than two times the max allowable density in the underlying zoning district may be permitted when 0.05 acres of common open space per dwelling unit is provided.

By this standard, the proposed 28 Lot subdivision would require 1.40 acres of open space (approximately 30% of the site).

The proposed development provides the minimum 1.40 acres open space with a maximum density of 6.1 units/acre.

7. Impact Assessment/Analysis

Based on local agency coordination (see letters of coordination in Appendix), the impact of this development on existing public facilities and services will be minimal. There will be tie-ins to public water and sewer, which will cause a minimal additional demand on these utilities.

Water will be provided by the Town on Lincolnville and sewage will be provided by North Charleston Sewer District. Electricity will be provided by SCE&G and shall be services by existing power lines. All new and relocated utility lines will be underground.

The development is planned to have a 40' private right of-way roadway that will be owned and maintained by an HOA or offered for acceptance into the public road system (complying with all processes and requirements for such offerings). The project will have a single curb cut that will service a loop road system off Dunmeyer Hill Road. All lots within the development shall have access from the internal neighborhood road only; no lots shall have direct access to Dunmeyer Hill Road.

The planned development shall comply with all Charleston County Stormwater Ordinances and SCDHEC Regulatory requirements. For site locations within sensitive drainage basins prone to flooding additional stormwater design and construction requirements may be required by the Director of Public Works prior to Stormwater permit approval and issuance. Where possible and allowed by permit, the proposed site may connect its stormwater system with existing conveyances. Best Management Practices (BMP's) shall be utilized, installed, and maintained in compliance with applicable approved permits throughout all phases including, but not limited to, site development, construction, and post construction.

Applicant shall comply with Charleston County Stormwater Ordinances and SCDHEC

Regulatory requirements for pre and post construction water quality and quantity. Stormwater design, construction, and maintenance shall be in compliance with applicable approved Charleston County Stormwater Permits. Utilization of approved and permitted Low Impact Design elements is encouraged within a comprehensive site Master Drainage Plan.

Applicant will coordinate with SCDOT, Charleston County Public Works, and Charleston County Transportation Development regarding any transportation impacts.

8. <u>Traffic Study</u>

A traffic study is not required for this project; however, projected traffic generation, according to the most recent ITE trip generation manual, is 268 trips per day for the 28 lots subdivision.

9. <u>Development Schedule</u>

The infrastructure development is scheduled to occur in a single phase. Homes will be built as purchased.

10. <u>Open Space</u>

Open space areas will be provided within the development at various locations that interconnect with each other. Current planned amenities include passive parks and trails within the open space areas. Lighting would be planned for these areas depending on use and to satisfy both security needs and the possibility of evening use of each. This will be designed to meet all County regulations and will require site plan approval. This area will be owned and maintained by the HOA. Open space will be compliant with ZLDR Section 4.23.7.

11. <u>Streets</u>

The total site frontage is approximately 440 linear feet along Dunmeyer Hill Road. The subdivision is planned to have a 40' private or public right-of-way that will have a single curb cut that will service a loop road system off Dunmeyer Hill Road. HOA to own and maintain proposed road system.

12. Compliance with the ZLDR

- 1. Items not specifically addressed with this Planned Development shall comply with the Charleston County Zoning and Land Development Regulations for the R-4 Zoning.
- 2. The owner/developer shall proceed with the development in accordance with the provisions of these zoning regulations, applicable provisions of the Charleston County Comprehensive Plan, and with such conditions as may be attached to any rezoning to the applicable PD district.
- 3. The provisions of Article 3.10, Variances, of the ZLDR shall not apply to the Planned Development and all major changes to the Planned Development must be approved by County Council. Tree variances may be granted in accordance with Article 3.10 and all other sections of the ZDLR.

- 4. The proposed development compiles with the approval criteria contained in Section 4.23.9(E)(9) as explained herein:
 - A. This Planned Development complies with the standards contained in Article 4 of the ZLDR.
 - B. The development is consistent with the intent of the Comprehensive Plan and other adopted policy documents since the property will preserve the natural resources, such as large trees and wetlands, while providing for the expansion and growth of Charleston County.
 - C. The County and other agencies will be able to provide necessary public services, facilities, and programs to serve this development at the time it is developed. Please see Exhibit I for Letters of Coordination from the various public service providers in support of this development.

13. <u>Historical and Architectural Survey</u>

Project contains no historical or architectural sites. Please see GIS map of site from the South Carolina Historic Preservation located as Appendix 9.

Adjacent property west of site contains a cemetery. The development will require a 10-ft minimum vegetated buffer (utilizing the existing vegetation) in the Common Open Space along the western property line adjacent to the parcel containing the cemetery (not to count towards 40% requirement for Common Open Space).

14. Letters of Coordination

Letters of coordination for required agencies provided in appendix of this document.

15. <u>Dimensional Standards</u>

Density/Intensity and Dimensional Standards				
Maximum Residential	6.1 units per acre (Maximum build out for 4.62			
Density	Acres = 28 Units)			
Minimum Lot Area	3,000 Square Feet			
Minimum Lot Width	40 Feet			
Minimum Lot Depth	65 Feet			
Minimum Setbacks*				
Front/Street Side**	15 Feet (Primary & Accessory Structures)			
Side	5 Feet (Primary & Accessory Structures)			
Rear	10 Feet (Primary) & 5 Feet (Accessory)			
Maximum Impervious Lot	75%			
Coverage				
Maximum Height	35 Feet			
Maximum Building	2,000 Square Feet			
Footprint Size				

*Primary & accessory structure setbacks for <u>Residential</u> Lots <u>1-7 abutting</u> <u>Dunmeyer Hill Road</u> are <u>20' 10'</u> along the Dunmeyer Hill Road_ frontage (must comply w/ the right-of-way buffer).

**Lots 14/15 on conceptual plan shall have a 15'ft setback along ROW

In addition to this table, lot dimensional standards to comply with Section 26.4 of PD

16. Architectural Guidelines

The Architectural Guidelines of ZLDR Article 9.6 shall apply to this proposed Planned Development. Additionally:

- 1. The building materials include low maintenance, dent free vinyl siding, hardy plank siding, masonry, and stucco.
- 2. Garage doors should be enhanced when feasible through the use of carriage style material or window panels.

Renderings can be found in Appendix 8.

17. Lots to Abut Common Open Space

Project layout was designed to maximize accessibility of residential lots to common open space, with six lots immediately abutting common open space. All proposed lots are within 200' of an HOA common open space in order to maximize accessibility and use of these areas.

18. <u>Access</u>

The total site frontage is approximately 440 linear feet along Dunmeyer Hill Road. The subdivision is planned to have a 40' private or public right-of-way that will have a single curb cut that will service a loop road system off Dunmeyer Hill Road. The loop road system is proposed in an effort to eliminate the need for a cul-de-sac, T-turnaround, or a dead-end street. Sidewalks will be provided within the proposed right-of-way and comply with the requirements of ZLDR Article 8.10.

19. <u>Areas Designated for Future Use</u>

Project to be developed in a single phase, so there are no areas designated for future use in the current project scope. However, if an area is later designated for future use, it shall comply with ZLDR Article 4.23 below:

All areas designated for future expansion or not intended for immediate improvement or development shall remain in a natural state until such time as development permits are approved.

20. <u>Signs</u>

Signage for the subdivision will be compliant with the Charleston County ZLDR Article 9.11. Signage will be limited in total size to conform with the County requirements. The monument signage is to be integrated with landscaping with a preference for uplighting.

21. Parking

Except for as noted parking is to be provided per the Charleston County Zoning Ordinance current standards at the time of development.

• 2 spaces per unit (Off-street)

Note: Single Family residential units to provide 2 spaces per unit onsite. These can be provided in the driveway (*side by side*) or one (1) in the garage and one (1) in the driveway. In all applications pedestrian sidewalks are not to be obstructed due to parking. Parking shall be in compliance with ZLDR Article 9.3.

22. <u>Tree Protection</u>

The proposed Planned Development shall comply with all provisions of Article 9.4, Tree Protection and Preservation, of the ZLDR.

23. <u>Resource Areas</u>

This planned development shall protect any resources determined significant by the Planning Director including, but not limited to: agricultural soils and active farmland, buffer areas between active farmland and existing/planned future non-farm development, wetlands, mature trees, land adjacent to preserved farmland on neighboring properties, scenic views, water access and shoreline buffers, and habitat of species designated as of federal, state and local concern.

This planned development shall comply with all provisions of Article 9.4, Tree Protection and Preservation, of the ZLDR.

24. <u>Common Open Space</u>

The total combined acreage of freshwater wetlands, detention ponds, and buffers to be used as open space shall not comprise more than forty percent (40%) of the open space requirement provided. Minimum open space required is 1.40 acres for the 28 Lot subdivision (0.05 acres/lot).

Proposed sketch plan (Appendix 4) provides a detention pond 0.168 acres in size and wetlands 0.314 acres in size. Combined wetlands and pond consist of <u>39.6_34</u>% of the total common open space shown (1.40 acres).

Plantings in open space areas will be planned so as to screen between properties and provide a visual barrier.

Common Open Space to be owned and maintained by the HOA. Common Open Space shall comply with ZLDR Article 4.23.7.

25. <u>Home Owner's Association (HOA)</u>

A Home Owner's Association (HOA) Board of Directors will be created to own, manage, and maintain the residential roads & sidewalk, the drainage system, common open

space and amenity features. The HOA will be managed by the Developer collecting all fees and handling HOA responsibilities until all lots within the residential development are sold, at which time duties will be turned over to a successor chosen by the HOA.

The HOA will be responsible for taking ownership and maintaining all common areas, parks, ponds, associated furnishings, pathways and improvements. They will also fund any private lighting repairs, landscaping, and buffers maintenance.

All of these items will be owned and maintained by the Developer until the ongoing maintenance and ownership is assumed by the HOA.

The HOA shall fund, own, and maintain the stormwater system components, structures, and shall ensure they are maintained to permitted standards. Stormwater pond constitutes significant percentage of open space calculation. Any modification to permitted pond configuration will require revision to approved comprehensive site drainage plan and issuance of Stormwater permit above staff approvals.

HOA approval is not required prior to submittal of applications for zoning permits.

26. Additional Guidelines

Each unit and/or building within this Planned Development will be carefully located so that each will have a reasonable view and privacy. Consideration will be given to building regarding topography, the protection of existing trees, and/or other aesthetic or environmental conditions.

1. Site Lighting

Site Lighting shall comply with ZLDR Section 9.6.

2. Garbage Disposal

Garbage collection will be handled by private trash pickup of roll out cans. Covenants and restriction from the HOA will dictate requirements for trash can screening in the residential development.

3. Additional Building & Vehicular Limits

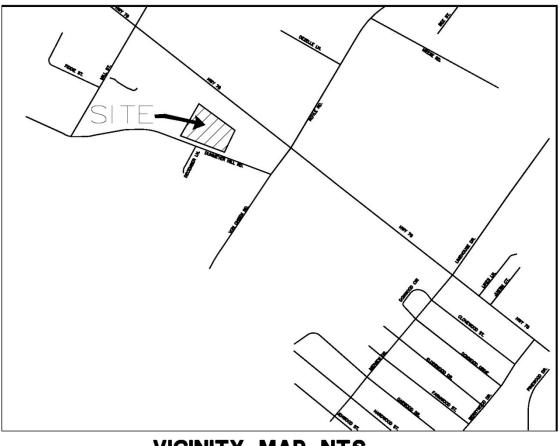
Other than occasional deliveries, heavy truck traffic will be prohibited in the development. Overnight parking of eighteen wheel vehicles will be prohibited.

4. Landscaping & Buffer Requirements

Landscaping & Buffer requirements shall comply with ZLDR Articles 9.4 and 9.5. Project to include S2 Buffer Type (20' minimum buffer) along Dunmeyer Hill in accordance with Section 9.5.4.: however, the 20-foot buffer may be reduced to 10 feet on Residential Lots abutting Dunmeyer Hill Rd. The reduced buffer must be planted with the density of the County S2 Buffer Type in accordance with Section 9.5.4.

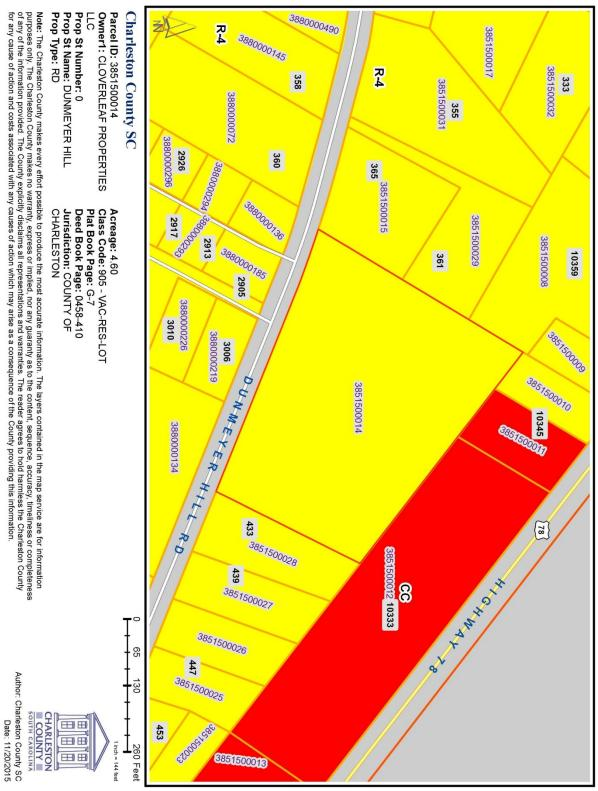
27. Appendices

1. Location Map



VICINITY MAP NTS

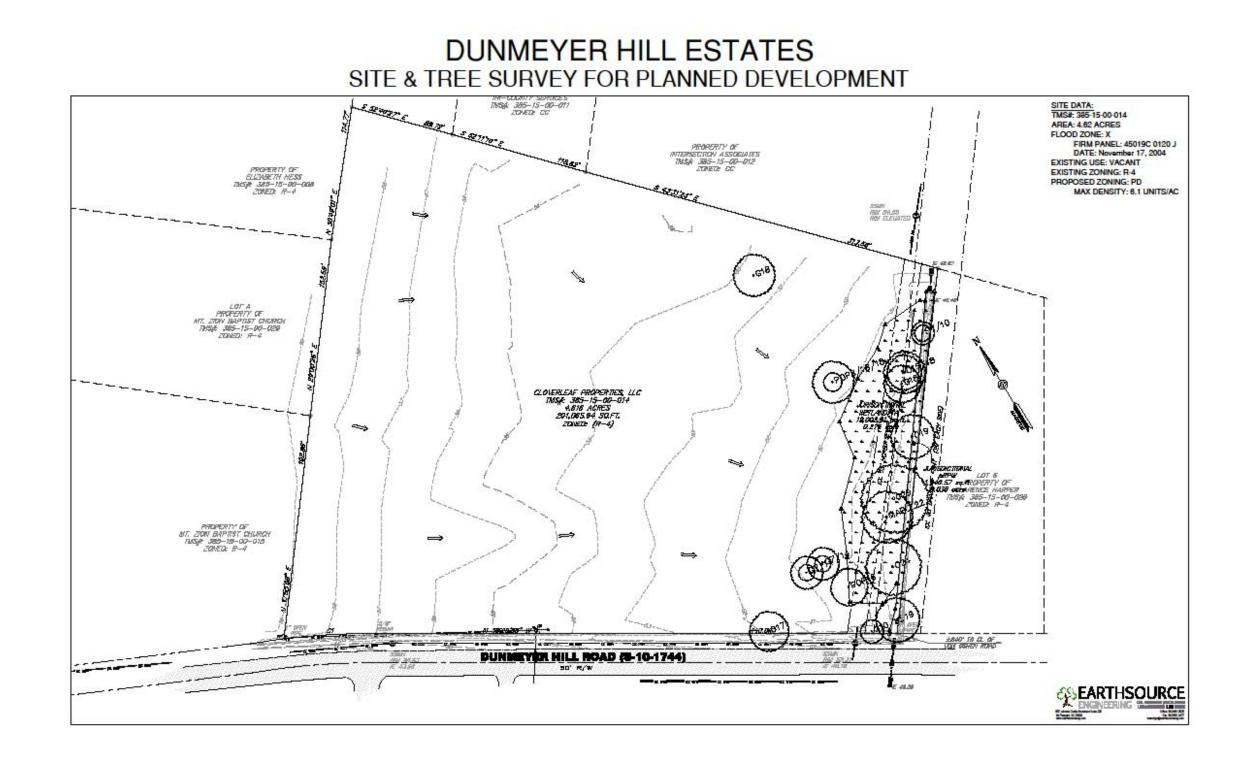
2. Current Charleston County Zoning Map (R-4)



Dunmeyer Hill Estates

Planned Development Guidelines

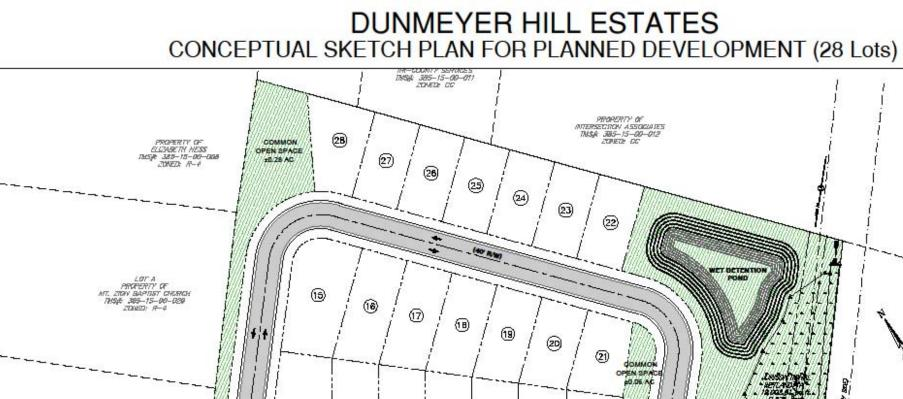
3. <u>Survey of Tracts Including Trees (By Elmer Surveying, LLC)</u>

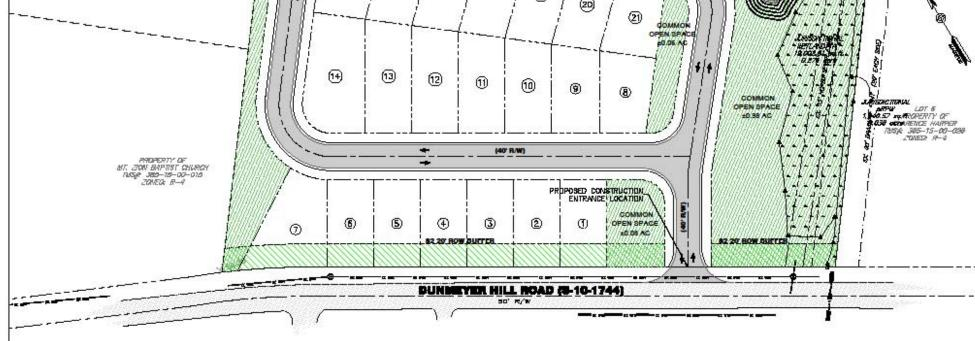


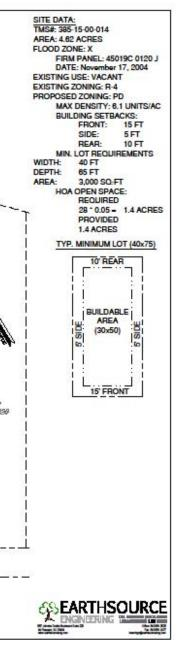
Dunmeyer Hill Estates

Planned Development Guidelines

4. Conceptual Sketch Plan

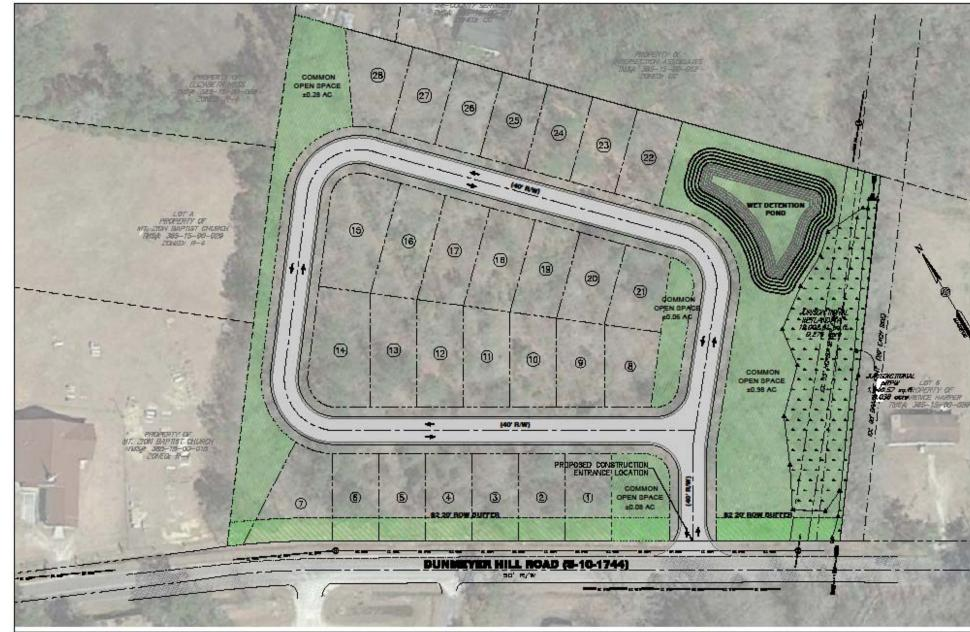


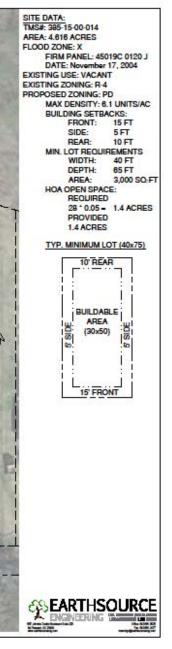




5. Conceptual Sketch Plan w/ Aerial

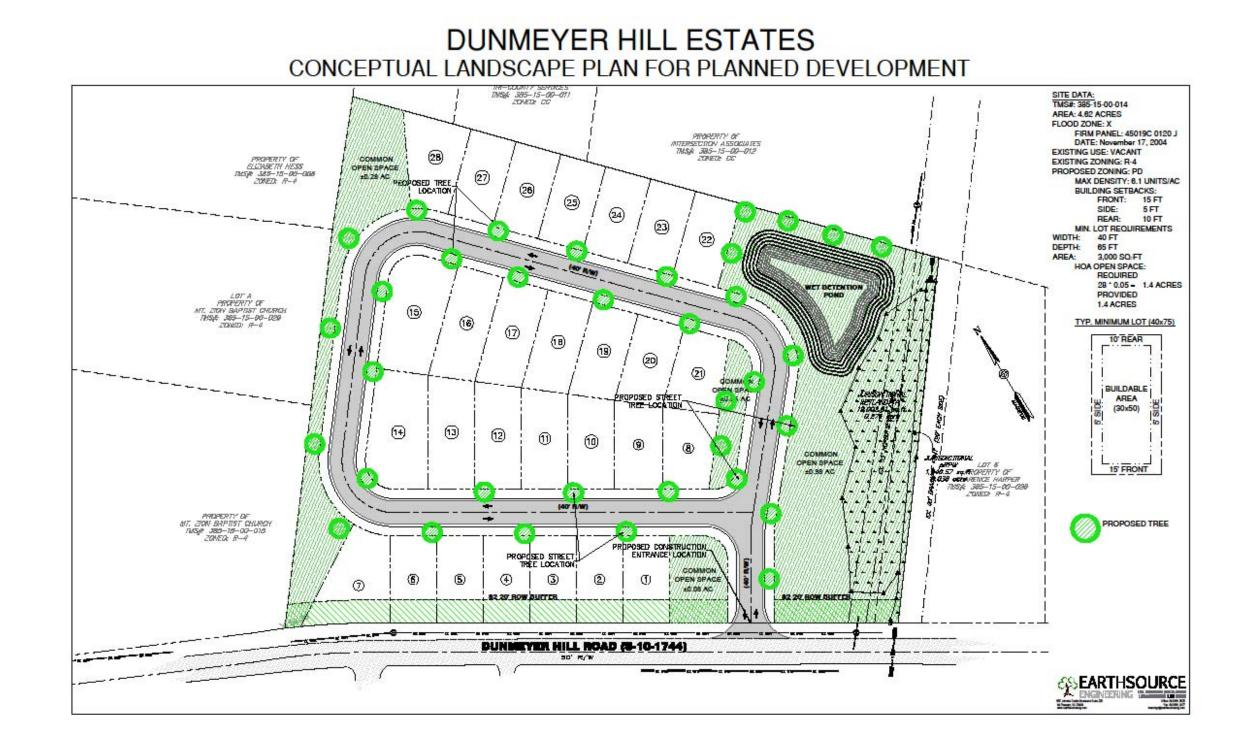
DUNMEYER HILL ESTATES CONCEPTUAL SKETCH PLAN W/ AERIAL FOR PLANNED DEVELOPMENT





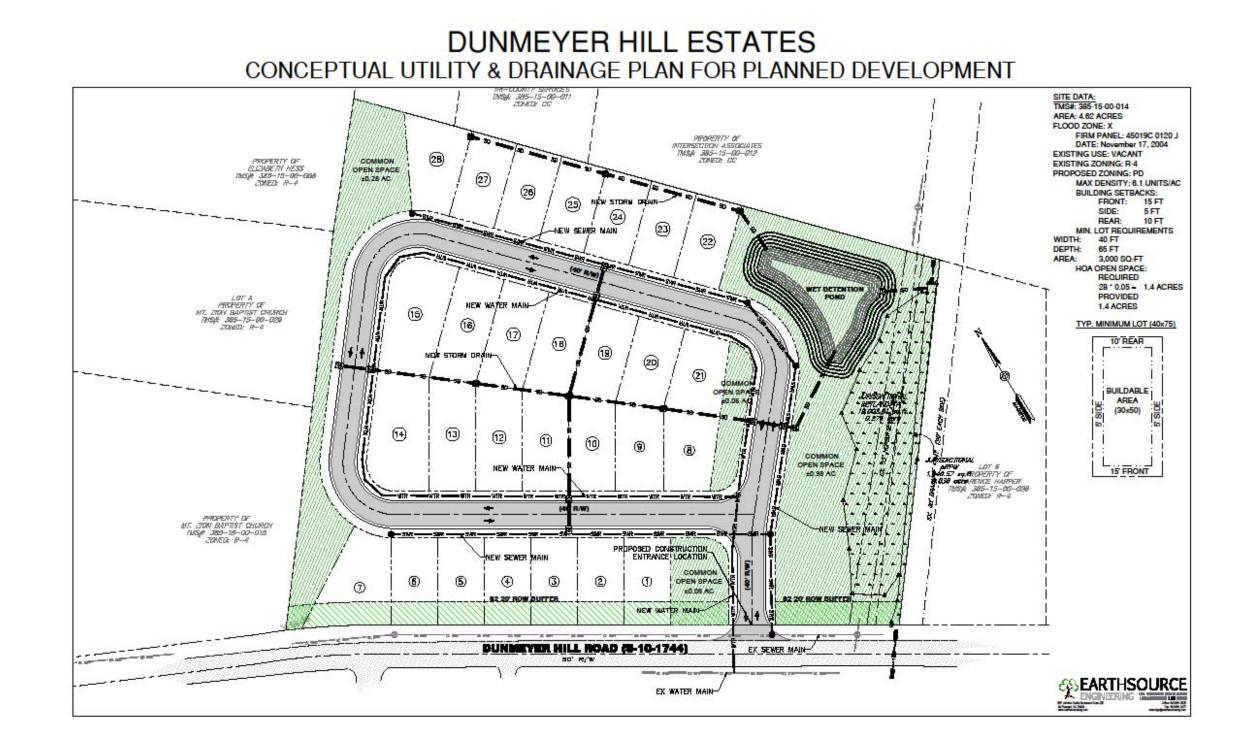
Planned Development Guidelines

6. <u>Conceptual Landscape Plan</u>



Planned Development Guidelines

7. Conceptual Utility & Drainage Plan



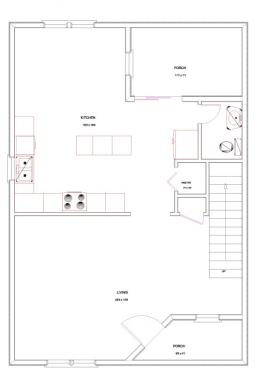
8. <u>Typical Single Family Residential Elevation</u>

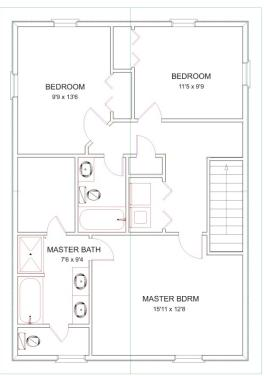
Dunmeyer Hill Estates



Conceptual Rendering and Floor Plans

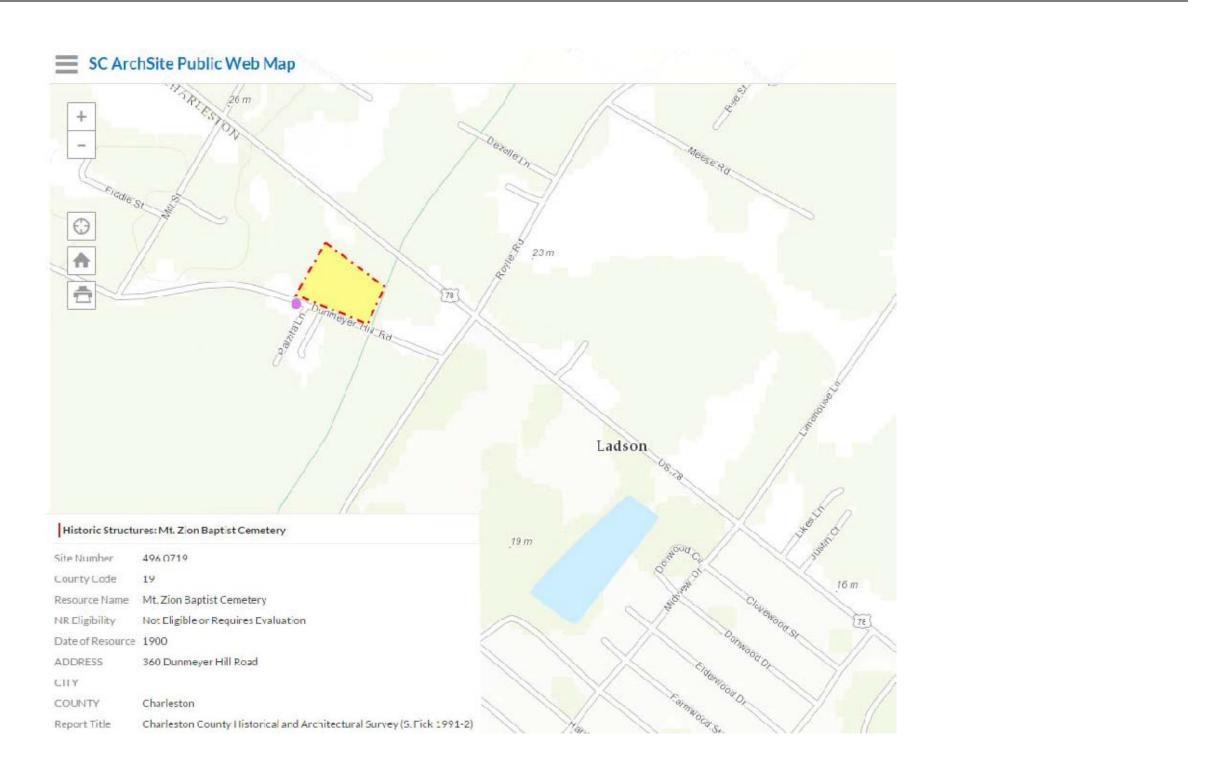






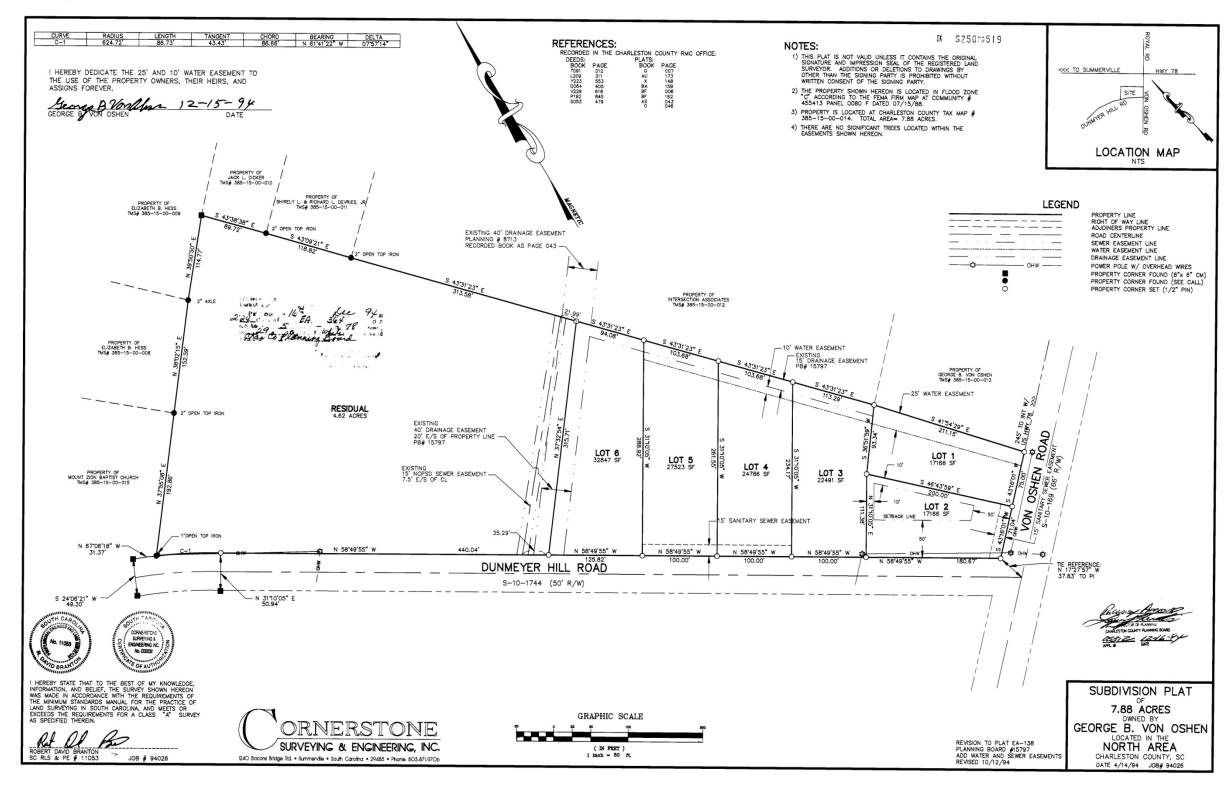
Planned Development Guidelines

9. <u>Historical and Architectural Survey</u>



Planned Development Guidelines

10. <u>Recorded Plat of Property</u>



Letter of Coordination - SCDOT 11.

Wofford Stribling

From:
Sent:
To:
Cc:
Subject:
Attachments:

Fleming, Juleigh B. [FlemingJB@scdot.org] Friday, February 26, 2016 3:26 PM striblingw@earthsourceeng.com Grooms, Robert W. FW: Dunmeyer Hill Estates - Letter of Coordination Layout.pdf; Zoning Map.pdf

Wofford,

Thanks for providing us with a site plan for the proposed Dunmeyer Hill Estates site. We do not object to the location of the proposed driveway. Once you have full construction plans completed for the site please submit an application for encroachment permit within EPPS. Also, please make sure to include a full drainage study as required in Chapter 10 of the SCDOT ARMS manual with your submittal. Please let us know if you have further questions.

Thank you! JuLeigh & Fleming

District Permit Engineer



6355 Fain Street North Charleston, SC 29406

Desk: 843-746-6722

From: Wofford Stribling [mailto:striblingw@earthsourceeng.com] Sent: Friday, February 26, 2016 11:34 AM To: Fleming, Juleigh B. Cc: admin@earthsourceeng.com Subject: Dunmeyer Hill Estates - Letter of Coordination

Hey Juleigh,

Per my voicemail, please see attached information regarding the Dunmeyer Hill project. We're looking for a letter of coordination from the DOT to go along with our PD submittal. If you could please advise if you need any additional information, I'd appreciate it!

TMS#385-15-00-014



(843) 881-2477 (Fax) striblingw@earthsourceeng.com

12. Letter of Coordination - Town of Lincolnville Public Works



June 13, 2016

Mr. Wofford Stribling Earthsource Engineering 886 Johnnie Dodds Blvd #200 Mt Pleasant, SC 29464

Re: Letter of Availability forproposed 28 lot subdivision off of Dunmeyer Rd in Lincolnville(TMS#: 385-15-00-014)

Mr. Stribling,

I am pleased to inform you that The Town of Lincolnville be able to provide water service to the project referenced above. Services will be provided in accordance with the Town's standard operating policies and procedures.

Any cost associated with providing service will be determined when a finalized/approved plan is submitted to our office.

For more information or questions, contact me by phone at (843) 609-6114 or by emailing me at Incs3455444@att.net.

Sincerely,

Lecond Janua

Mr. Leland Shannon Commission of Public Works

13. Letter of Coordination - North Charleston Sewer District

North Charleston Sewer District

7225 STALL ROAD/P.O. BOX 63009 NORTH CHARLESTON, SC 29419 Telephone (843) 764-3072 Fax (843) 764-2655

11/23/2015

Attn: Meggan Bernhardt

Re: Sanitary sewer availability to TMS 3851500014

Dear Meggan Bernhardt,

Please be advised that sanitary sewer service is available to TMS 3851500014. However, there is no service to the property line. The property owner is responsible for installing a service into the main line or manhole located in an easement/right-of-way next to the property. If this property is subdivided, the property owner will be responsible for any sewer line modifications necessary to provide sewer service to each lot. If you have any questions, please call me at 843-764-3072.

Sincerely,

hein Trepe

Kevin Trepen Capital Projects Specialists

14. Letter of Coordination - Charleston County Public Works (Roads)

James R. Neal Director 843.202.7600 Fax 843.202.7601 jneal@charlestoncounty.org



Lonnie Hamilton, III Public Services Building 4045 Bridge View Drive, Suite A301 North Charleston, SC 29405-7464

Mr. Wofford L. Stribling, P.E. Earthsource Engineering 886 Johnnie Dodds Boulevard, Suite 200 Mt. Pleasant, SC 29464

> RE: LETTER OF COORDINATION REQUEST DUNMEYER HILL ESTATES PLANNED DEVELOPMENT

Dear Mr. Stribling:

This letter acknowledges that you have notified Charleston County Public Works regarding your intent to develop a residential subdivision project near Lincolnville referred to as Dunmeyer Hill Estates. The Public Works Department is prepared to review your plans.

Please continue to submit documentation directly to the County Zoning and Planning Department other than specific encroachment permit applications for County right-of-way and drainage easements. These applications should be provided to the Public Works Department to the attention of Mr. Herbert Nimz at the address listed above.

Sincerely,

Matthew Fountain, P.E., P.G. Engineering Manager

MF:bw

c: James R. Neal, P.E., Public Works Director Joel Evans, Zoning and Planning Director Herbert Nimz, Civil Engineer I



American Public Works Association

www.charlestoncounty.org

15. Letter of Coordination - USACOE Jurisdictional Determination Receipt

REPLY TO ATTENTION OF	DEPARTMENT OF THE ARM CHARLESTON DISTRICT, CORPS OF ENGINEERS 69A Hagood Avenue CHARLESTON, SOUTH CAROLINA 29403-5107	¥ *
	DEC 2 1 2015	
Regulatory Division	. 145	
To Whom It May Concern:		
This is to acknowle	dge receipt of your project submittal to the	Charleston District
Regulatory Division for rev	iew.	
SAC Number:	015-01765-250	
Applicant: Clos	exteal Properties LLC	· · · · ·
0	neyer Hill Subdivision	
Project Manager:	David Willow	*
		а У 28
All future inquiries	regarding this matter should be directed to	the Project Manager at
(843) 329-8044. Additiona	I information about the Charleston District	Regulatory Program and
Public Notice postings can	be found at our web site located at http://	www.sac.usace.army.mil/
	U.S. Army Corps of Engi Regulatory Division Charleston District	neers

Letter of Coordination - Charleston County Stormwater Division 16.



843,202,7600 Fax 843.202.7601 ineal@charlestoncounty.org Lonnie Hamilton, III Public Services Building 4045 Bridge View Drive, Suite A301 North Charleston, SC 29405-7464

James R. Neal Director

July 19, 2016

Mr. Wolford L. Stribbling, P.E. Earthsource Engineering 886 Johnnie Dodds Boulevard, Suite 200 Mount Pleasant, SC 29464

RE: DUNMEYER HILL ESTATES PUD ; TMS # 385-15-00-014

Dear Mr. Stribbling,

We have reviewed the draft Dunmeyer Hill Estates Planned Development. Guidelines, dated May 15, 2016, for a single family residential development utilizing small custom built modular units located on Dunmeyer Hill Road. At present, this letter represents sufficient coordination with the Public Works Stormwater Division in order to continue the revised planned development rezoning process for the property.

The proposed development being located on Dunmeyer Hill Road will be permittable provided the project is in compliance with Charleston County Stormwater Program Permitting Standards and Procedures Manual. Additional review, coordination, and approval by the Public Works Department will be required during the County Stornwater Permitting review and permitting process.

Sincerely,

Frank Pardullo

Frank Pandullo, P.E., PWLF Stormwater Utility Manager & Technical Manager

CC: Charleston County Planning Department (Andrea Harris-Long, AICP) Charleston County Public Works Department (Frank Pandulio P.E., PWLF) File



uner an Public Works Association

www.charlestoncourty-org-

Letter of Coordination - Charleston County Road Division 17.

James R. Neal Director 843.202.7600 Fax 843.202.7601 jneal@charlestoncounty.org



Lonnie Hamilton III Public Services Building 4045 Bridge View Drive, Suite A301 North Charleston, SC 29405-7464

Mr. Wofford L. Stribling, P.E. Earthsource Engineering 886 Johnnie Dodds Boulevard, Suite 200 Mt. Pleasant, SC 29464

> RE: LETTER OF COORDINATION REQUEST DUNMEYER HILL ESTATES PLANNED DEVELOPMENT

Dear Mr. Stribling:

This letter acknowledges that you have notified Charleston County Public Works regarding your intent to develop a residential subdivision project near Lincolnville referred to as Dunmeyer Hill Estates. The Public Works Department is prepared to review your plans.

Please continue to submit documentation directly to the County Zoning and Planning Department other than specific encroachment permit applications for County right-of-way and drainage easements. These applications should be provided to the Public Works Department to the attention of Mr. Herbert Nimz at the address listed above.

Sincerely,

2

Matthew Fountain, P.E., P.G. Engineering Manager

MF:bw

James R. Neal, P.E., Public Works Director C: Joel Evans, Zoning and Planning Director Herbert Nimz, Civil Engineer I



American Public Works Association

www.charlestoncounty.org

18. Letter of Coordination - Charleston County School District

County SCHOOL DISTRICT

June 13, 2016

Dear Mr. Stribling,

Wofford Stribling Civil Engineer – Earthsource Engineering 886 Johnnie Dedds Blvd., Suite 200 Mt. Pleasant, SC 29464 843-881-0525

Operations

RE: Dunmeyer Hill Road Development, TMS# 385-15 00 014

Gerrita Postlewait 5.parintendent of Schools

Please aou

Jeff Borowry, P.E. Chief Operating Office:

Sean Hughes Prector of Operational Planning Please accept this letter as "Proof of Coordination" for the acre development known as "Durmeyer Hill Estates" located on Durmeyer Hill Road in the Lincolnville area in Charleston County (TMS #: 385-15-00-014), containing 28 single family homes.

To determine an estimation of additional students any development will create, the following formula is used: on an average of A students per single-family unit and 2 students per multi-family unit which is then divided by the number of kindergarten through twelve grade levels (which is a total of 13 levels) to get a grade level average. That average is multiplied by the number of grade levels per school level and rounded to the nearest whole number.

Vision 20

CHARLESTON ACHIEVING EXCEL ENGS

The locations you supplied will involve three (3) different school zones. The expected impacts to caroliments are as follows;

- Elementary School, 5 students
- Middle School, 3 students
- High School, 3 students

We are supplying you the names of the schools that fall within the attendance area where your development will take place. These are subject to change. The information is as follows:

Elementary School: Middle School: High School: Ladson Elementary School Deer Park Middle School R.B. Stall High School

Please contact me if there are additional questions or needs.

Sincerely

Sean C. Hughes, LEED AP Director of Operational Planning Operations Charlesten County School District Phone: (843) 566-8190

8909 Bridge View Drive + North Charbeaux, SC 20105 + iel. (\$43) 566 6100 + Gaz. (\$43) 743-2528 + overclassificida rom

19. Letter of Coordination - CARTA

Wofford Stribling

From:	Ryan McClure (ryanm@bcdcog.com)
Sent:	Monday, May 23, 2016 10:50 AM
To:	Wofford Stribling
Subject:	RE: Dunmeyer Hill Estates - Letter of Coordination

Mr. Stribling,

Thank you for contacting us regarding your project located on Dunmeyer Hill Road, TMS# 385-15-00-014. Currently, there is no CARTA service in the Dunmeyer Hill Road area. As a result, no approvals are required by CARTA.

Kind Regards,

Ryan D. McClure Planner 2

BCD Council of Governments 1362 McMillan Avenue, Suite 100 North Charleston, SC 29405 <u>www.bcdcog.com</u> <u>ryanm@bcdcog.com</u>

O - 843.529.0400 ext 224 C - 843.801.1950

From: Wofford Stribling [mailto:striblingw@earthsourceeng.com] Sent: Friday, May 20, 2016 7:13 PM To: Ryan McClure Subject: Dunmeyer Hill Estates - Letter of Coordination

Mr. Ryan,

Need your help on an item for PD I'm working on in Charleston County. Planning is asking for a letter of coordination with CARTA for a new residential subdivision project we're working on near Lincolnville. The project site is located on Dunmeyer Hill Road. I have attached a concept plan for the subdivision. The project will consist of 28 Lots accessed by a private road r/w with a privately owned and maintained drainage system.

TMS#385-15-00-014

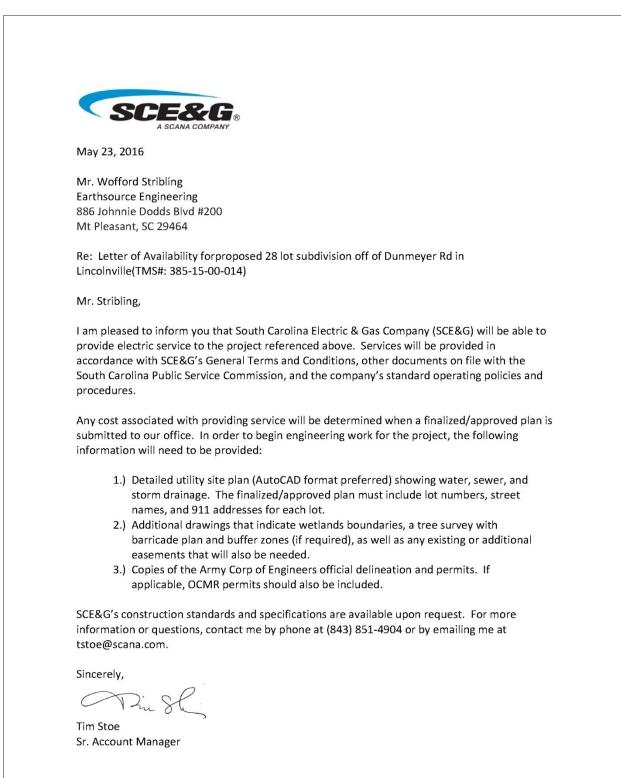


Civil Engineer (843) 881-0525 (Tel.) (803) 707-8382 (Mob.) (843) 881-2477 (Fax) stiblingw@earth.sourceeng.com

20. Letter of Coordination - Fire Department

C & B Volunteer Fire Department 509 Royle Road P.O. Box 113 Ladson, SC 29456-0113 (843) 873-0714 June 13, 2016 To whom it may concern: Re: Dunmeyer Hill Estates TMS# 385-15-00-014 Summerville, SC 29485 The property located on Dunmeyer Hill Road (TMS# 385-15-00-014) is located within the limits of C&B Volunteer Fire Department. We will respond whenever requested. Sincerely, Anita L. Franklin Anita L. Franklin Secretary/Treasurer 843-327-4749 (cell)

21. Letter of Coordination - SCEG



22. <u>Referenced ZLDR</u>

- Section 4.23.7
- Chapter 9 (Entirety)